Kākāriki Karaka Recovery Monthly Status Report: June 2022

Reporting Period:

31/5/2022 - 30/6/2022

Recovery Programme Status: How are we tracking to our goal "Preventing Extinction"?

Overall:

- The population in the South Branch Hurunui appears to be experiencing a severe decline and will likely require more intensive monitoring and protection to persist under the current conditions. Additional data analyses and a survey in September are planned to determine the true extent of the decline.
- The establishment of a new population at Brook Sanctuary is continuing to look positive.
- There is still a significant vulnerability to this population for rapid decline during mast events a priority for 2022 was determining the next sites to establish new populations. For the 22/23 season this will be re-establishing a population in the Hawdon Valley.
- COVID response continues to create uncertainty regarding translocations/releases, as well as day to day management of the species in the wild and captivity. Contingency plans are in place and Rangers have been trained to support captive operations if required.
- There is a Critical Issue regarding how to sustain progress (and ideally momentum) in the programme once J4N funding ends. This needs to be a focus for the Governance Group in 2022.

Milestones from this month

Milestone

- 32 wild nests were confirmed this season: 10 in South Branch Hurunui (7 successful, 3 unknown outcome), 12 Brook (6 successful, 2 unknown outcome, 4 failed) and 10 on Blumine (1 successful, 7 unknow outcome, 2 failed)
- Large mixed flocks (31 birds seen in one flock) of unbanded and banded kākāriki karaka have been seen in the Brook Sanctuary.
- Work has begun in the Hawdon Valley to accommodate next seasons releases.
- Cat trapping has begun in the Hawdon Valley and South Branch Hurunui.
- Birds are still breeding at Issacs and Orana Park which will mean possible releases planned for the end of September/start of October 2022.
- Meetings between iwi, University of Canterbury, and DOC to establish post-graduate iwi students studying the effects of predation on kākāriki karaka.
- RFID bands were attached to six chicks at TICWT, and monitoring is ongoing.
- The DOC field teams had their end of season debrief at Cass Field station. Positive outlooks form the teams, and no major problems were raised.
- Recovery Group met at Isaac's for June Hui on 27 June, a successful meeting was held with discussions on Operations and Captive Programmes, Taxonomy & Hybridisation, and next steps for Translocations.

Project Issues (new actions bold and italicised)

Critical Issues	Priority	Action Required	Owner	Date First Raised
HT ensure Blumine island Orange-fronted parakeet population understanding and protection is obtained?		Understand how J4N roles can most effectively support Blumine priorities	Director NSI	27/02/2019 To be resolved as J4N plan developed.
How to ensure that work is not being compromised by access constraints, including elevated river levels and restrictions imposed by adjacent leaseholders?		Build relationships and understandings with Mt White, Eskhead and Lake Taylor stations to establish greater security of access.	Director ESI	28/10/2020 Still a live issue, access restrictive for some valleys
How to ensure that COVID responses, such as Traffic Light Setting changes and interregional travel restrictions, do not impact translocations?		Support travel required to enable translocation as required.	Director ESI	5/11/2021 No current issue
How to bring post-graduate research students on board to support addressing data deficiencies for Orange-fronted parakeets?		Continued research into existing knowledge gaps to be supported by J4N positions that need to be recruited asap.	Director ESI	29/6/2022 Progress being made, issue on track for resolution.
How to sustain progress made and momentum in the programme gained during J4N funding boost?		Need to determine funding path going forward to maintain baseline recovery programme actions and continue species' recovery.	Director ESI	1/6/2022 Governance Group discussion and action required on this.
How to confirm, understand and manage the apparent significant decline in the South Branch population?		Need to determine whether population is declining, by how much, why, and what management actions can be initiated to reverse decline.	Director ESI	29/06/2022 Governance Group discussion and action required on this.
How to ensure sufficient VHF bands are available for OFP use in North Canterbury releases in 22/23 and on an ongoing basis?		Determine best course of action for tracking kākāriki karaka following releases in 22/23, with only 24 frequencies available due to kea research. This will limit our ability to understand release outcomes.	Director Bio	29/06/2022 Recovery Group members to recommend appropriate way forward to Recovery Group Leader.

Actions for GG Consideration (updates bold and italicised)

Team	Issue	Context	Recommended Actions	Risk of not proceeding	Status
Eastern South Island	How to sustain progress made and momentum in the programme gained during J4N funding boost?	Significant progress has been made by new kākāriki karaka Ops team, but resource for this will end in June 2024. There is significant concern that gains and momentum will be lost, and the species recovery will go backwards if this team is not adequately resourced.	Develop a plan for adequate resourcing of the Kākāriki Karaka Operations Team beyond June 2024	 Species recovery momentum lost. Number and size of wild populations declines. Translocations to new sites will not be possible. Species goes extinct. 	Awaiting Governance Group discussion (next meeting scheduled for 2 August 2022).

OPERATIONS REPORT

Population situation (includes captive and wild sites)

SITE	Situation				
ORUAWAIRUA/BLUMINE ISLAND	Approximately 81 birds (based on survey conducted in August 2020) 10 nests confirmed this season (at least 1 unsuccessful)				
BROOK WAIMĀRAMA SANCTUARY	 Approximately 69 birds (based on sightings of banded birds over the past 5 months) 104 banded birds released to date 69 banded birds detected over the past 5 months 11 additional banded birds were previously detected, but not in the past 5 months 19 banded birds have not been detected since their release 5 banded birds have been found dead Unbanded chicks are not accounted for at this stage 12 nests confirmed this season (at least 4 unsuccessful) 				
HAWDON VALLEY	 Likely no birds Surveys undertaken in 2021/22 have not detected kākāriki karaka. 				
POULTER VALLEY	 Likely no birds Surveys undertaken in 2021/22 have not detected kākāriki karaka. 				
SOUTH BRANCH HURUNUI	 Approximately 107 (89-125) birds (based on mark-resight analysis in Fig. 1) Population appears to be experiencing a severe decline 10 nests confirmed this season 				

NORTH BRANCH HURUNUI	 At least 2 birds (based on 2021/22 searches) 3 localised OFP sightings (2 sightings of a male OFP and 1 of a female OFP) recorded over two days in July 2021
ISAACS CONSERVATION & WILDLIFE TRUST	 20 adults, 7 chicks 10 breeding pairs. 2 pairs have hatched 1 chick and 6 chicks. 2 pairs not breeding, have swapped aviaries and birds around to see what happens. 1 non-breeding pair has been released
ORANA WILDLIFE PARK	 10 adults 0 1 older pair (on display) 0 2 pairs breeding 0 2.2 birds for flock mating
AUCKLAND ZOO	 5 adults 1 breeding pair, 1 non-breeding pair, 1 single male
MT BRUCE	• 2 adults o 1 pair on display
TOTAL POPULATION ESTIMATE	Current Total ≈ 303 birds (including chicks in captivity) • Captive ≈ 44 (37 adults and 7 chicks) • Wild ≈ 259 2020/21 Total ≈ 351 birds 2019/20 Total ≈ 304 birds 2018/19 Total ≈ 180-230 birds (pending revision)
	2018/19 Total ≈ 180-230 birds (pending revision)

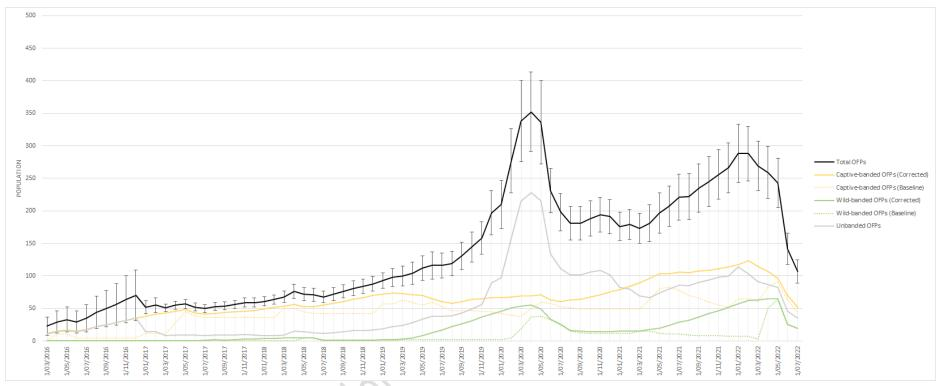


Fig. 1: Rolling population estimate for OFPs in the South Branch of the Hurunui, based on mark-resight survey data collected in the year leading up to each date. Error bars represent 95% confidence intervals. The analysis includes a 2-month pre-survey period to determine the baseline number of banded birds present. The impact of releasing birds in the wild is only fully realised in surveys that commenced after the date of their release. An interim correction factor has been applied to account for this.

Trapping Update

Table. 1: Total pests caught in DOC150, DOC200, DOC250 and cat traps. This represents all predators caught in traps the Hawdon, Andrews, Poulter and South Branch Hurunui valleys.

Month	Cat	Ferret	Hedgehog	Mouse	Rat	Stoat	Weasel	Other	Total pests
Jul-21	0	0	2	0	41	1	0	2	46
Sep-21	1	1	3	1	231	7	2	0	246
Oct-21	0	0	0	27	262	13	3	3	308
Nov-21	1	1	1	3	118	5	0	4	133
Dec-21	0	0	8	45	80	8	5	2	148
Jan-22	4	1	33	16	425	61	8	7	555
Feb-22	3	0	3	24	195	17	10	0	252
Mar-22	1	0	20	4	99	13	3	0	140
Apr-22	0	0	2	2	2	0	0	0	6
May-22	7	0	12	6	85	13	10	0	133
Jul-22	0	0	4	6	21	1	2	0	34
Total	10	3	78	126	1525	137	37	18	1934

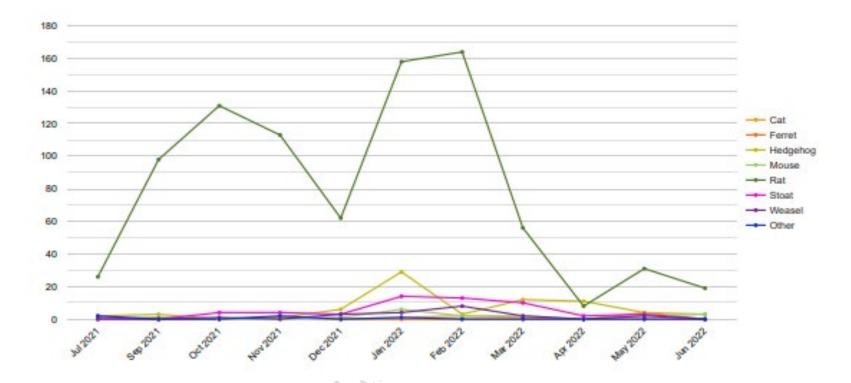


Figure. Monthly total for predators caught in the Hawdon Valley. Note traps we not checked in July and August this is due to capacity and weather conditions. Of note post-1080 operations rats are still caught; this is along the front faces and may represent a significant area for re-invasion.

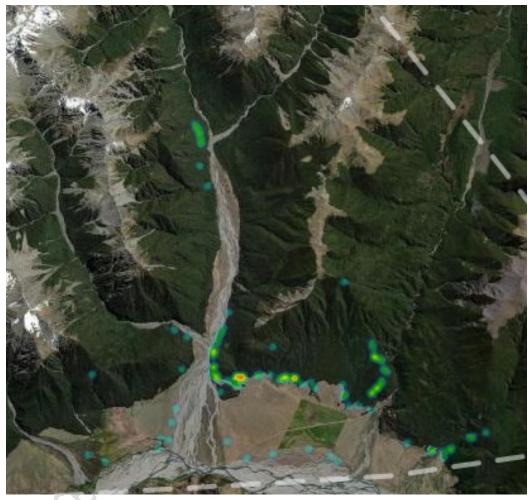


Figure: Heat map showing where rats have been caught post 1080 operation (April – July 2022) in the Hawdon Valley (green to red colours = low to high catch rates). Regions of primary re-invasion are from the camping/farmland areas.

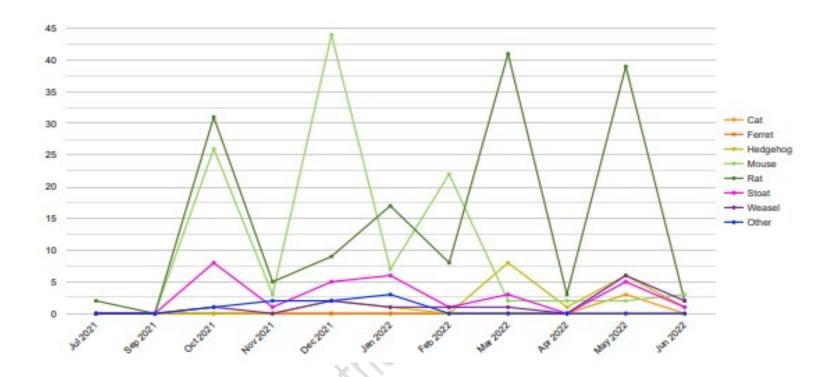


Figure. Monthly total for predators caught in the South Branch Hurunui. Note traps were not checked in August, this due to capacity, access or weather conditions. Of note Nov and April few traps were checked.

Work programme (includes captive, operations, and research)

SITE	Last Month – What happened since last report?	Next Month – What is planned for next month?
Rangiora	 Bait station installation in the Hawdon Valley Clearing sites around the Hawdon Biv so two additional portacom units can be installed – used for accommodation and storage 22/23 Monitoring RFID banded chicks Cat trapping Aviaries set up in the Hawdon End of season debrief for the whole team Servicing feeder cameras Servicing trunk cameras Need feed trials 	South Branch Hurunui Service feeder cams - SB Refill feeders South Branch Research SB winter stock up - seeds, cameras, batteries etc Hut check list update Install DOC200s at cat traps Cat trapping live capture Install more cat traps Add motolures to cat traps Hawdon Valley Clearing area for portacom in Hawdon Prepare new release site Install new aviaries Photo analysis Training hikingNZ and others (monitoring team to learn) how to run the cat trapping network Trap checks and maintenance Cut walking track into research biv Pig control Hawdon Add motolures to cat traps Install more cat traps Andrews Poulter Valley Monitor new feed trials Clean feeders and fix feeders Team analysis for feeder cameras End of season report writing Cat bait stations to build

Oruawairua	 Monitoring of all nests Feeder cameras installed Monthly trap and device checks Public access track cut Resource consent work for 2x Portacom units 	 Nest search Track maintenance trap checks Clean and check cameras at Brook Build nest boxes (take supplies up) Logistics - cleaning boat quarantine Build relationships with local Rūnanga Brook survey
Science	 Field research described above Progressed discussions on RFID bands, feeder modifications, transmitters, predator surveillance, research planning, post-graduate students, etc. Updated status of research initiatives Circulated Blumine Island research plan Updated release site decision matrix Updated several app features 	 Field research described above Complete RFID band and reader trials Refine and test feeder modifications Modify cameras to reduce issues with condensation during damp and rainy periods Modify app to record more detailed data on other threatened species Update summary graphs and charts for 2021/22 Revise history of nests in Hawdon and Poulter Plan digitisation of historic data Provide guidance for surveys, nest monitoring, feeder monitoring, etc.
Captive	Some breeding continuing, chicks will be held over winter.	Construction of additional aviaries.
	Releasedilliger	