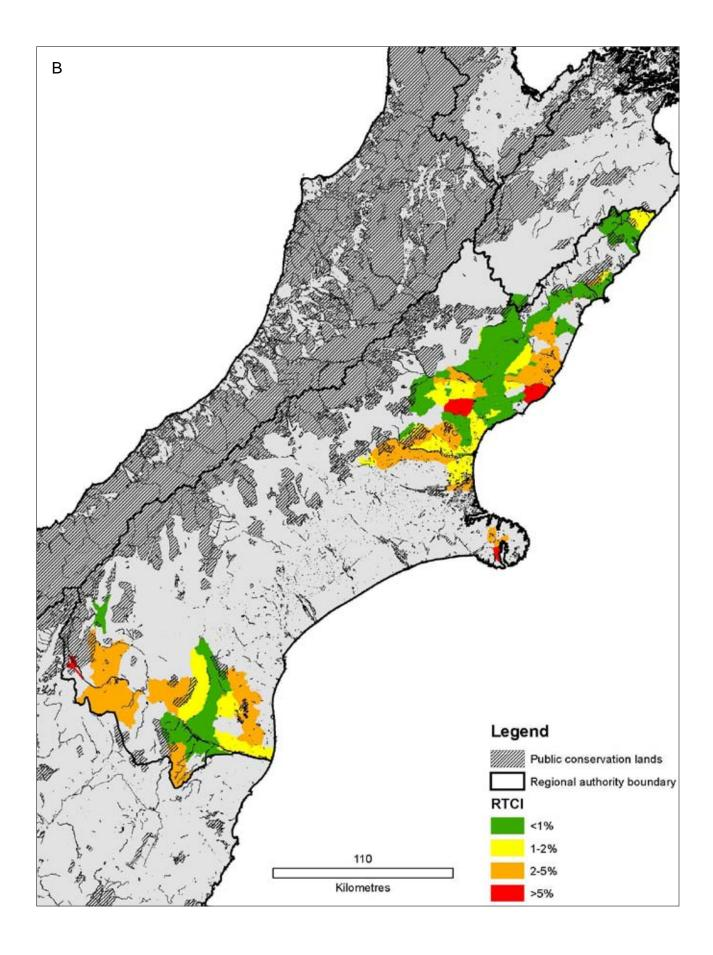


Figure 11. Canterbury Region. A: Number of years that some form of Animal Health Board-funded possum control has been undertaken in operational polygons (control data were collected from 1996/97 to 2003/04). B: The most recent residual-trap-catch index (RTCI) recorded within each operational control area under some form of Animal Health Board-funded possum control. Public conservation lands are shown (hatched area).



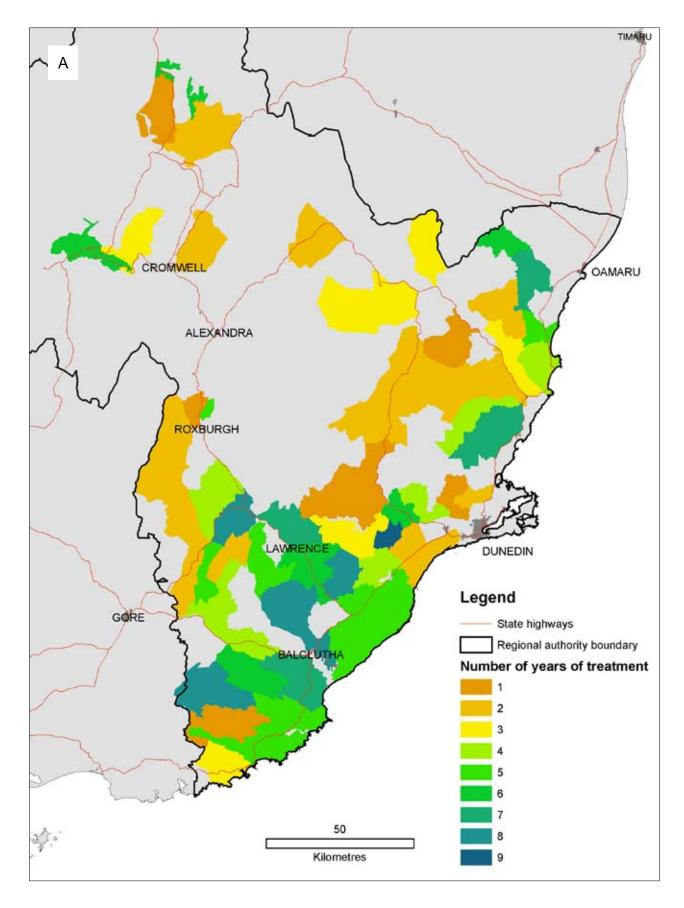
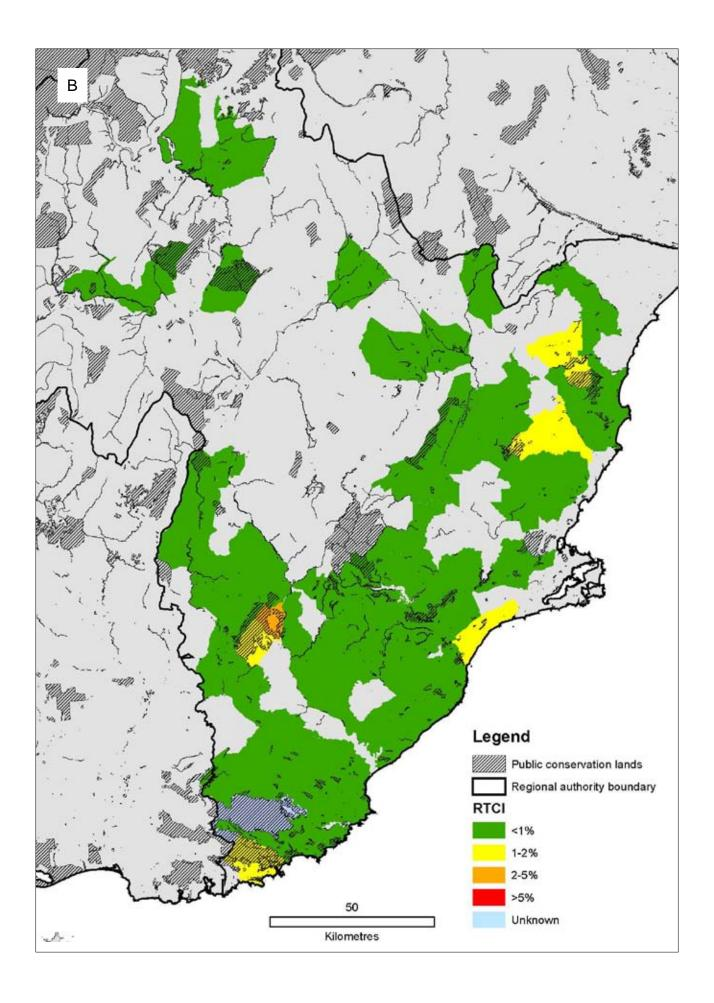


Figure 12. Otago Region. A: Number of years that some form of Animal Health Board-funded possum control has been undertaken in operational polygons (control data were collected from 1996/97 to 2003/04). B: The most recent residual trap-catch-index (RTCI) recorded within each operational control area under some form of Animal Health Board-funded possum control. Public conservation lands are shown (hatched area).



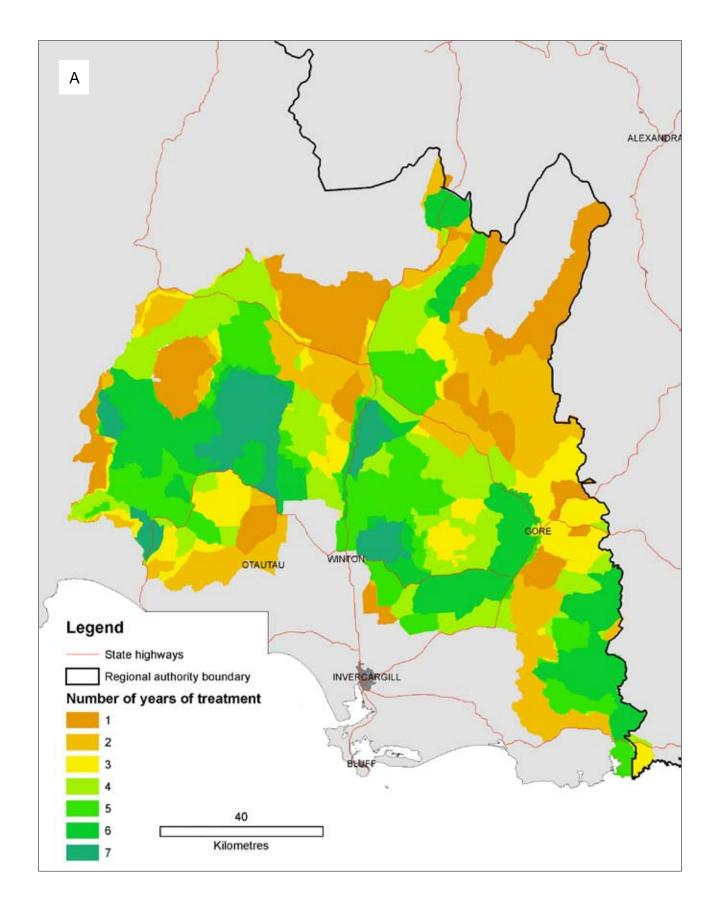


Figure 13. Southland Region. A: Number of years that some form of Animal Health Board-funded possum control has been undertaken in operational polygons (control data were collected from 1997/98 to 2003/04). B: The most recent residual-trap-catch index (RTCI) recorded within each operational control area under some form of Animal Health Board-funded possum control. Public conservation lands are shown (hatched area).