

Cover image: Waikahoa Bay campsite, Mimiwhangata Scenic Reserve. Photo: DOC

September 2014, New Zealand Department of Conservation



This document is protected by copyright owned by the Department of Conservation on behalf of the Crown. Unless indicated otherwise for specific items or collections of content, this copyright material is licensed for re-use under the Creative Commons Attribution 3.0 New Zealand licence. In essence, you are free to copy, distribute and adapt the material, as long as you attribute it to the Department of Conservation and abide by the other licence terms.

To view a copy of this licence, visit http://creativecommons.org/licenses/by/3.0/nz/  $\,$ 

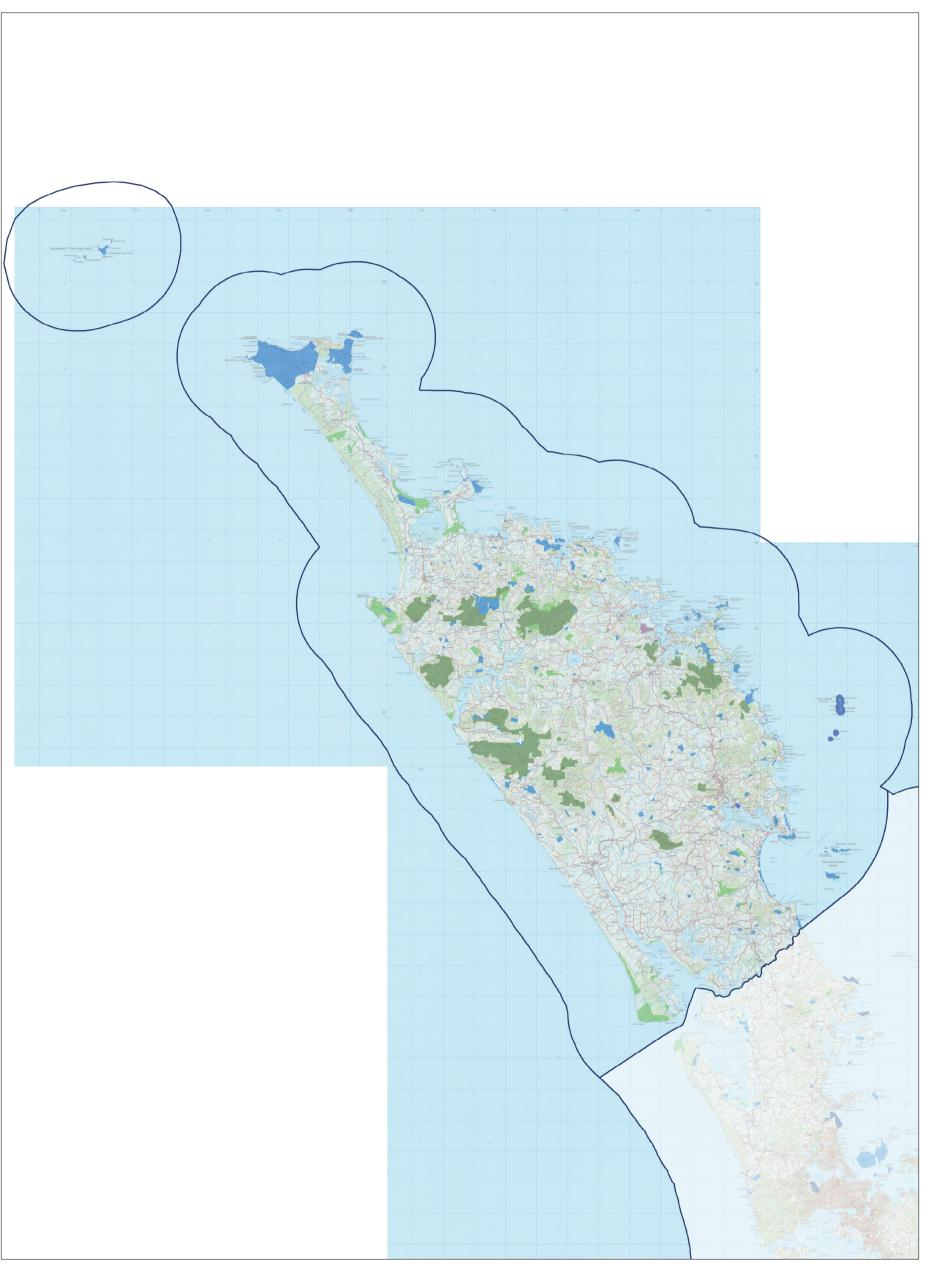
The Department of Conservation gives no warranty in relation to the data and accepts no liability for any loss, damage or costs relating to any use of the data. Cadastral and topographic information derived from Land Information New Zealand.

ISBN 978-0-478-15018-6 (print) ISBN 978-0-478-15020-9 (online)

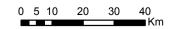
In the interest of forest conservation, we support paperless electronic publishing.

## Contents

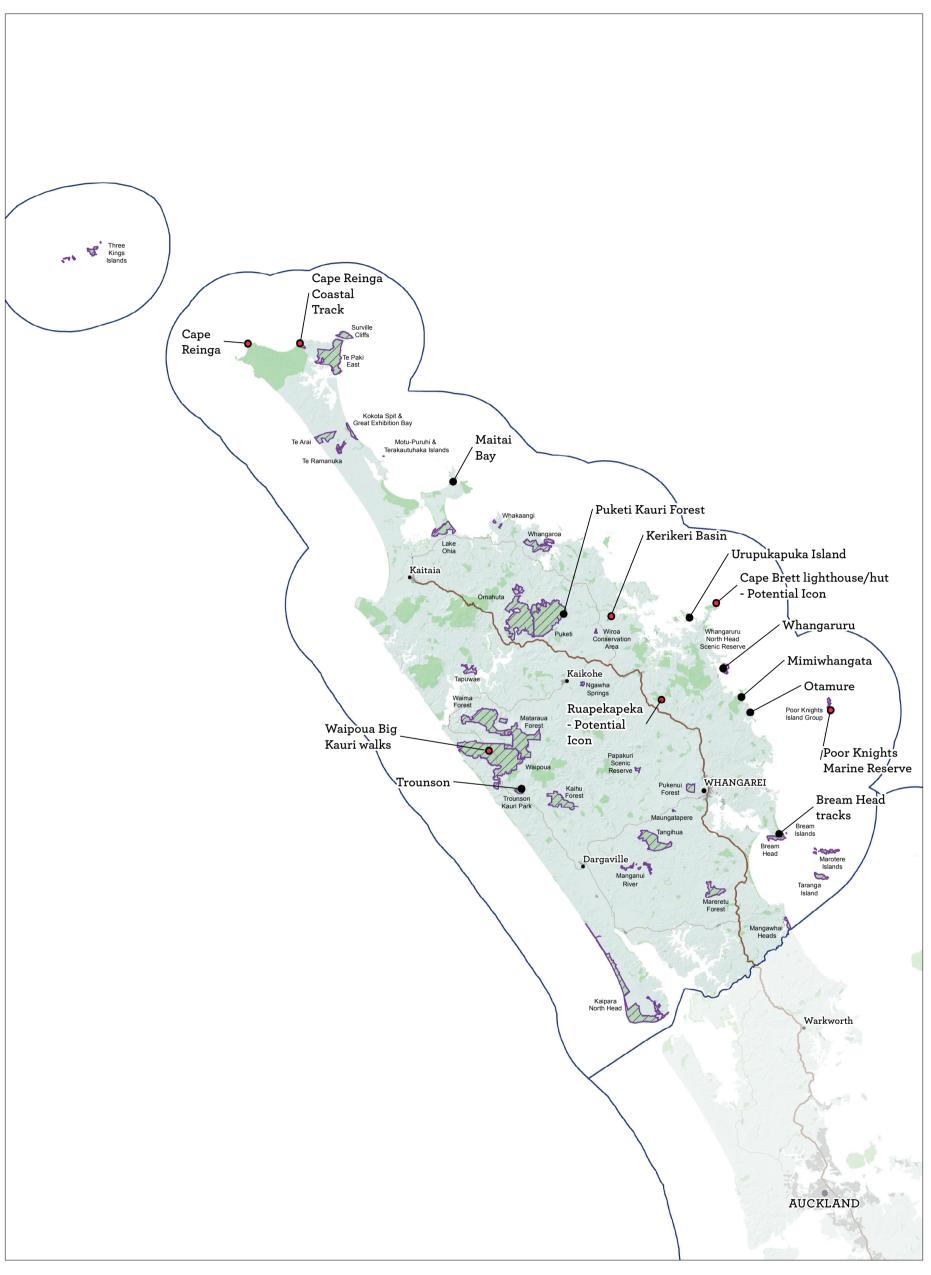
Map 1: Northland overview (see also public conservation land inventory maps and tables 7.1–7.13)			
Map 2: Ecosystem priorities and Icon and Gateway destinations			
Map 3: Visitor management zones overview (see also visitor management zone maps 8.1–8.13)			
Map 4: Aircraft access zones overview (see also aircraft access maps 9.1–9.13)	8		
Map 5: Places overview	9		
Map 5.1: Manawatāwhi/Three Kings–Te Paki Place	10		
Map 5.2: Parengarenga–Aupori–Kaimauau–Karikari Place	11		
Map 5.3: Ahipara–Herekino–Raetea–Warawara Place	12		
Map 5.4: Whangaroa–Cavalli Place	13		
Map 5.5: Puketi–Omahuta Place	14		
Map 5.6: Bay of Islands Place	15		
Map 5.7: Northern Kauri Coast Place	16		
Map 5.8: Poutu–Kaipara Place	17		
Map 5.9: Whangaruru–Mangawhai Coast Place	18		
Map 5.10: Mangakahia–Tutamoe–Tangihua Place	19		
Map 6: Detail maps index	21		
Maps 7.1–7.13: Public conservation land inventory maps and tables	23		
Maps 8.1–8.13: Visitor management zones—detail maps	55		
Maps 9.1–9.13: Aircraft access zones—detail maps	68		
Legend	Inside back cover		



Map 1 Northland overview Conservation Management Strategy Northland



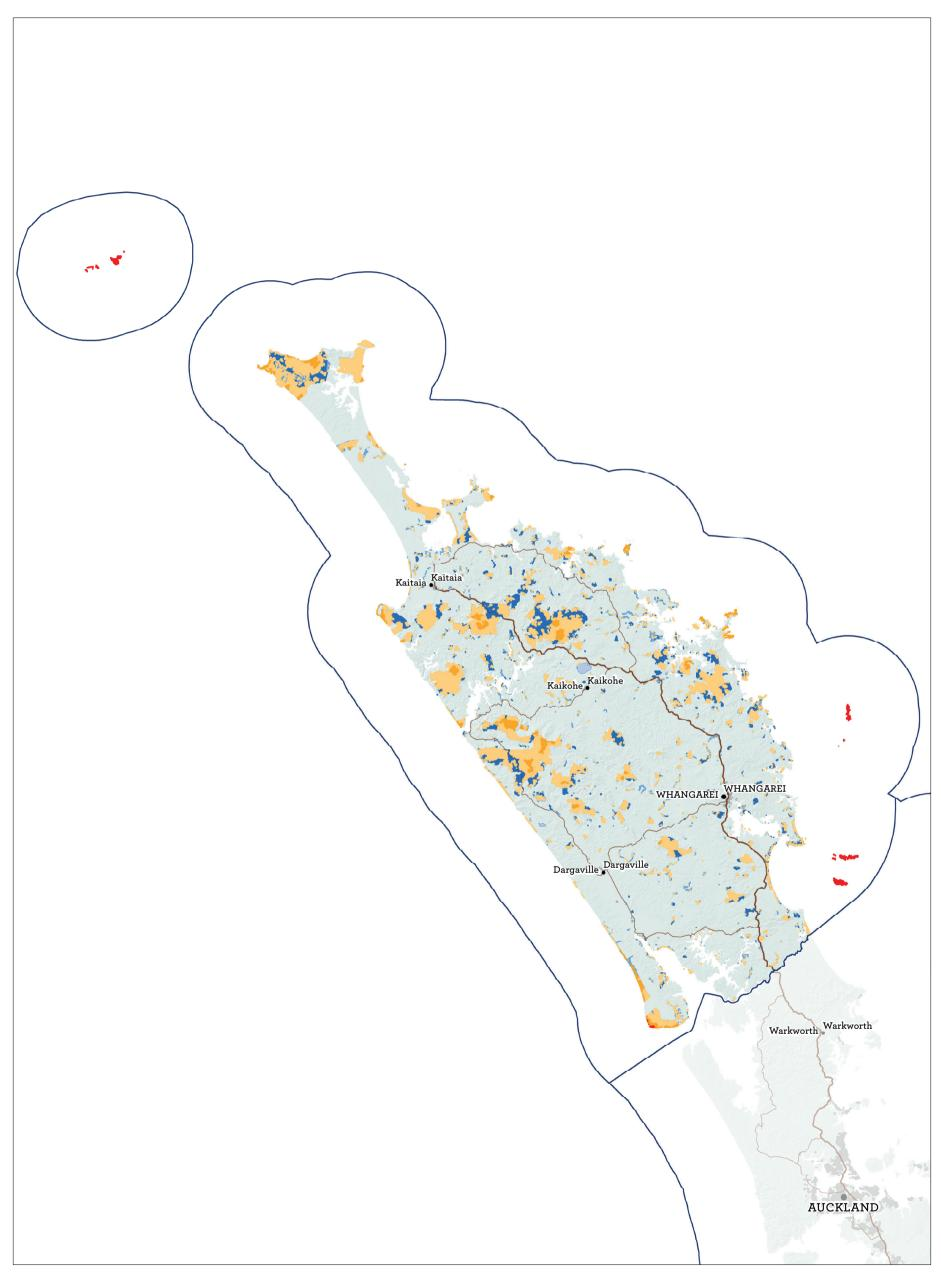




Map 2 Ecosystem priorities and Icon and Gateway destinations Conservation Management Strategy Northland

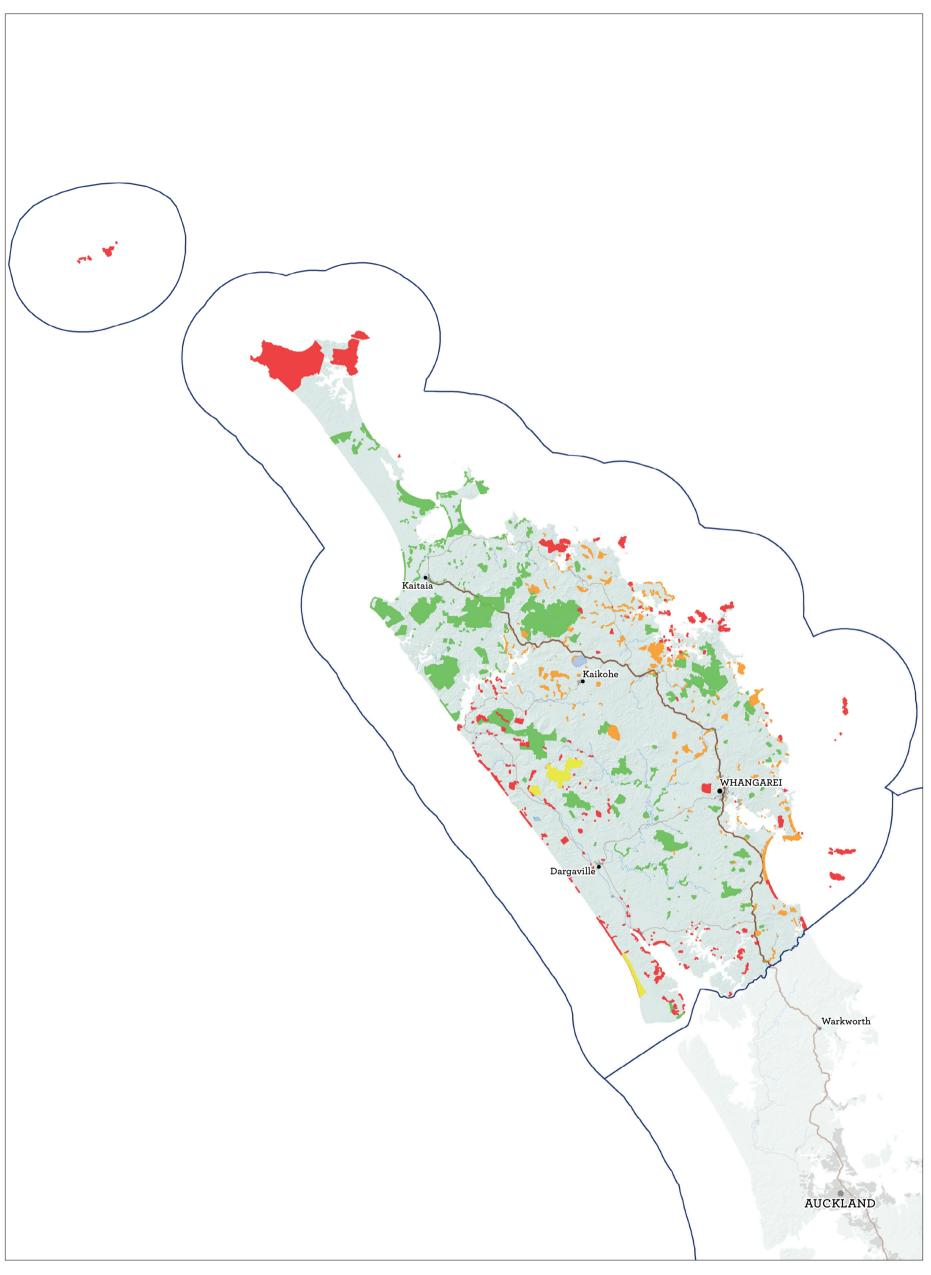






Map 3 Visitor management zones overview Conservation Management Strategy Northland





Map 4 Aircraft access zones overview Conservation Management Strategy Northland

