

Conservation Management Strategy

East Coast Conservancy

1998 - 2008

Volume II



Department of Conservation Te Papa Atawhai

Conservation Management Strategy for East Coast Conservancy

1998 - 2008

Volume II Inventory of Lands Managed By the Department of Conservation East Coast Conservancy

Published by:

Department of Conservation East Coast Conservancy P O Box 668 Gisborne

ISBN: 0-478-21807-9

How To Use Volume Two




As a user of this volume you are likely to have an interest in a particular place managed by the Department. Volume Two contains an inventory of all the places managed by the Department in this Conservancy and these are arranged alphabetically, according the geographical subregion that they fall into. If you are interested in a particular place you might use this volume as follows:

- Look for the alphabetical listing of all areas managed by the Department in the Conservancy which can be found at the start of this volume.
- A Look for the subregion beside the place.
- Look for the section in Volume Two that relates to that subregion. The place will be found alphabetically within it.

The various details of each place managed by the Department are set out on separate pages. There are also a location map and a features map for each place on the facing pages (in some cases where the place is particularly large e.g. Te Urewera National Park, two pages are devoted to the inventory description and two to the maps).

INVENTORY MAPS

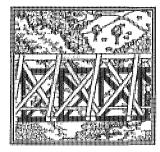


- Location Map: This map shows the general context of each place, giving some indication of topography and situation within the Conservancy.
- Features Map: This map shows the physical features of each place in terms of vegetation, waterways and places of interest. Legal boundaries are also indicated in some cases.

The inventory entries relate back to the general context section (Section Two of Volume One). Broad management objectives for each subregion and 'Implications for Subregions' can be found at the end of each management activity in Section Three. Principal management objectives can also be found in this section.

The different categories in the inventory give specific information and an explanation of these is given below:

INVENTORY KEY



Title: Name determined by the Department, using any gazetted name.

Field Centre: The Departmental field centre that is responsible for operational matters regarding the area.

Inventory Ref: The number assigned to the area by the Department. The first three characters indicate which NZMS map-sheet the majority of the land is on, the last three digits indicate the number within each map-sheet.

Local Authority: The local authority responsible for the land under the Local Government Act (1974).

File Ref: Any Departmental files concerning the area.

Sub-Region: The geographical sub-region that the area falls into.

Area: The land area in hectares (some not yet determined).

Tangata Whenua: The principal iwi/hapu associated with the area.

C.M.P.: Has a Conservation Management Plan been prepared for the area? (yes or no, expiry date indicated).

Legal Description: The legal description of the area (note: some of the larger Legal Descriptions are listed as an appendix at the end of their inventory entry).

General Description: The principal character(s) that the area is managed for.

Conservation Values: Including details about vegetation, fauna, history, culture and recreation.

Threats: Threats to natural and historic values of each place including plant and animal pests, fire, visitor pressure, adjacent landaus etc.

Management Needs: Determined by field centre staff and specialists, including pest control, fencing, survey needs, recreation.

Management Objective: Principle management objectives such as General Ecosystems Management, (referenced to Section Three of Volume One) that are relevant to each place.

References: Sources referred to in the text (see bibliography for full references).

Alphabetical Index of Land Managed By The Department

Ahikouka Conservation Area (With Z15002, 014) Eastern Coast Z15003 42 Anaura Bay Scenic Reserve Eastern Coast Z16016 38 Anaura Bay Recreation Reserve Eastern Coast Z16016 38 Anaura Stream Conservation Area Tairawhiti W19036 186 Aorangiwai Scenic Reserve Tairawhiti W15008 188 Apanui Gravel Pit Waioeka W15511 114 Awanui Conservation Area (With Z15003, 014) Eastern Coast Z15002 42 Begley's Fill Scenic Reserve Tairawhiti W19027 190 Bushy Knoll Road Conservation Area Tairawhiti X18008 192 Cook Landing Site National Historic Reserve Eastern Coast Z14008 46 Eart Island (Wildlife Refuge Reserve) Eastern Coast Z14008 46 Ercpeti Scenic Reserve Tairawhiti W19030 196 Gray's Bush Scenic Reserve Tairawhiti W19030 196 Gray's Bush Scenic Reserve Tairawhiti Y18010 198 Hangaroa Scenic Reserve Tairawhiti Z17010 202 Henry Loisel Scenic Reserve Tairawhiti Z17010 202 Henry Loisel Scenic Reserve Tairawhiti Z17010 202 Herenga Scenic Reserve Eastern Coast Z14002 50 Herick's Bay Boat Ramp Reserve Eastern Coast Z14002 50 Hick's Bay Boat Ramp Reserve Eastern Coast Z14001 52 Hine Rae Historic Reserve Hairawhiti W1508 116 Hurtness Creek Conservation Area Western Coast W15508 16 Hurtness Creek Conservation Area Waioeka W16508 116 Hurtness Creek Conservation Area Te Urewera W18501 82 Kakariki Conservation Area Te Urewera W18008 82 Kakariki Conservation Area Te Urewera W18008 82 Kakariki Conservation Area Tairawhiti W19042 206 Kakariki Scenic Reserve Tairawhiti W19042 206 Kakariki Scenic Reserve Tairawhiti W19042 206 Kakariki Scenic Reserve Tairawhiti W19043 208 Kakariki Scenic Reserve Tairawhiti W19040 204 Jobson's Swamp Wildlife Reserve Tairawhiti W1904 204 Mahamara Tairawhiti W1904 204 Mahamara Z14009 188 Long Point Conservation Area Raukumara Z14009 188 Long Point Conservation Area Tairawhiti W19004 204 Mahamara Scenic Reserve Tairawhiti W19007 210 Mangamharani Scenic Reserve Tairawhiti W19007 226 Manganoe Caves Scenic Reserve Tairawhiti W19007 226 Manganoe Stream Bed Tairawhiti W19007 226 Manganoe Stream Conservation Area Tairawhiti W1900	NIAME	CLIDBECTON	Tra do to	DAGE
Anaura Bay Scenic Reserve Eastern Coast Z16015 40 Anaura Bay Recreation Reserve Eastern Coast Z16016 38 Anaura Stream Conservation Area Tairawhiti W19036 186 Aorangiwai Scenic Reserve Tairawhiti W15008 188 Apamui Gravel Pit Waioeka W15511 114 Awamui Conservation Area (With Z15003, 014) Eastern Coast Z15002 42 Begley's Fill Scenic Reserve Tairawhiti W19027 190 Bushy Knoll Road Conservation Area Tairawhiti X18008 192 Cook Landing Site National Historic Reserve Eastern Coast Z14008 46 Erepeti Scenic Reserve Tairawhiti W19027 44 East Island (Wildlife Refuge Reserve) Eastern Coast Z14008 46 Erepeti Scenic Reserve Tairawhiti W19004 194 Fastern Roast Z14008 46 196 Erepeti Scenic Reserve Tairawhiti X18009 196 Gray's Bush Scenic Reserve Tairawhiti X18009 200 </td <td>Name</td> <td>Subregion</td> <td>Number</td> <td>Page</td>	Name	Subregion	Number	Page
Anaura Bay Scenic Reserve Eastern Coast Z16015 40 Anaura Bay Recreation Reserve Eastern Coast Z16016 38 Anaura Stream Conservation Area Tairawhiti W19036 186 Aorangiwai Scenic Reserve Tairawhiti W15008 188 Apamui Gravel Pit Waioeka W15511 114 Awamui Conservation Area (With Z15003, 014) Eastern Coast Z15002 42 Begley's Fill Scenic Reserve Tairawhiti W19027 190 Bushy Knoll Road Conservation Area Tairawhiti X18008 192 Cook Landing Site National Historic Reserve Eastern Coast Z14008 46 Erepeti Scenic Reserve Tairawhiti W19027 44 East Island (Wildlife Refuge Reserve) Eastern Coast Z14008 46 Erepeti Scenic Reserve Tairawhiti W19004 194 Fastern Roast Z14008 46 196 Erepeti Scenic Reserve Tairawhiti X18009 196 Gray's Bush Scenic Reserve Tairawhiti X18009 200 </td <td></td> <td></td> <td></td> <td></td>				
Anaura Bay Scenic Reserve Eastern Coast Z16015 40 Anaura Bay Recreation Reserve Eastern Coast Z16016 38 Anaura Stream Conservation Area Tairawhiti W19036 186 Aorangiwai Scenic Reserve Tairawhiti W15008 188 Apamui Gravel Pit Waioeka W15511 114 Awamui Conservation Area (With Z15003, 014) Eastern Coast Z15002 42 Begley's Fill Scenic Reserve Tairawhiti W19027 190 Bushy Knoll Road Conservation Area Tairawhiti X18008 192 Cook Landing Site National Historic Reserve Eastern Coast Z14008 46 Erepeti Scenic Reserve Tairawhiti W19027 44 East Island (Wildlife Refuge Reserve) Eastern Coast Z14008 46 Erepeti Scenic Reserve Tairawhiti W19004 194 Fastern Roast Z14008 46 196 Erepeti Scenic Reserve Tairawhiti X18009 196 Gray's Bush Scenic Reserve Tairawhiti X18009 200 </td <td>Ahikouka Conservation Area (With Z15002, 01</td> <td>4) Eastern Coast</td> <td>7.15003</td> <td>42</td>	Ahikouka Conservation Area (With Z15002, 01	4) Eastern Coast	7.15003	42
Anaura Bay Recreation Reserve Anaura Stream Conservation Area Anaura Stream Conservation Area Anaura Stream Conservation Area Anaura Stream Conservation Area Aorangiwai Scenic Reserve Tairawhiti Y15008 Apanui Gravel Pit Awanui Conservation Area (With Z15003, 014) Begley's Fill Scenic Reserve Tairawhiti X18008 Begley's Fill Scenic Reserve Tairawhiti X18008 Begley's Fill Scenic Reserve Tairawhiti X18008 Tairawhiti X18008 Tairawhiti X18008 Tairawhiti X18008 Tairawhiti X18008 Tairawhiti X18008 Tairawhiti X18009 Tairawhiti X18004 Tairawhiti X18004 Tairawhiti X18004 Tairawhiti X18004 Tairawhiti X18009 Tairawhiti X19000 Tairawhiti X18001 Tairawhiti X18001 Tairawhiti X18001 Tairawhiti X18001 Tairawhiti X18001 Tairawhiti X19002 Tairawhiti X19007 Tairawhiti X19008 Tairawhiti X19009 Tairawhiti X19009 Tairawhiti X19009 Tairawhiti X19009 Tairawhiti X19001 Tai	` '	•		
Anaura Stream Conservation Area Aorangiwai Scenic Reserve Aorangiwai Scenic Reserve Apamui Gravel Pit Awanui Conservation Area (With Z15003, 014) Begley's Fill Scenic Reserve Bushy Knoll Road Conservation Area Rushy Knoll Road Conservation Area Rairawhiti X18008 Rushy Knoll Road Conservation Area Rairawhiti Rushy Knoll Road Conservation Area Rairawhiti Rushy Knoll Road Conservation Area Rairawhiti Rushy Knoll Reserve Rairawhiti Rushy Rush	· · · · · · · · · · · · · · · · · · ·			
Aorangiwai Scenic Reserve Tairawhiti Wisooka Wisology 42 Begley's Fill Scenic Reserve Tairawhiti Wisooka Wisology Wisooka Wisology Wisooka Wisology Wisooka Wisology Wisooka W	·			
Apanul Gravel Pit				
Awanui Conservation Area (With Z15003, 014) Eastern Coast Z15002 42 Begley's Fill Scenic Reserve Tairawhiti W19027 190 Bushy Knoll Road Conservation Area Tairawhiti X18008 192 Cook Landing Site National Historic Reserve Eastern Coast Y18047 44 East Island (Wildlife Refuge Reserve) Eastern Coast Z14008 46 Erepeti Scenic Reserve Tairawhiti W18004 194 Fraser's Bush Scenic Reserve Tairawhiti W19030 196 Gray's Bush Scenic Reserve Tairawhiti Y18010 198 Hangaroa Scenic Reserve Tairawhiti Z17010 202 Herny Loisel Scenic Reserve Tairawhiti Z17010 202 Herenga Scenic Reserve Tairawhiti Z17010 202 Herenga Scenic Reserve Eastern Coast Z15001 48 Heruiwi Conservation Area Te Urewera V18501 80 Hick's Bay Boat Ramp Reserve Eastern Coast Z14002 50 Hick's Bay Conservation Area Eastern Coast Z14001 52 Hine Rae Historic Reserve Waiocka W16508 116 Huntress Creek Conservation Area Western Coast W15508 16 Hurumua Nature Reserve Tairawhiti W19046 204 Jobson's Swamp Wildlife Reserve Southern Coast X19020 64 Kaitawa Conservation Area Te Urewera W18008 82 Kakariki Conservation Area Tairawhiti W19042 206 Kakariki Scenic Reserve Tairawhiti W1904 206 Kakariki Scenic Reserve Tairawhiti W1904 206 Kakariki Scenic Reserve Tairawhiti W1900 210 Lakes Rotoroa & Lake Rotongaio Conservation Area Raukumara X15012 184 Kopuapounamu Conservation Area Raukumara X15012 184 Kopuapounamu Conservation Area Raukumara X15012 184 Kumi Conservation Area Southern Coast X20001 66 Lower Waiau Conservation Area Tairawhiti W19007 210 Lakes Rotoroa & Lake Rotongaio Conservation Area Tairawhiti W19008 214 Mahia Peninsula Scenic Reserve Tairawhiti W19008 224 Mangaone Caves Scenic Reserve Tairawhiti W19005 228 Mangaone Stream Bed Tairawhiti W19007 226 Mangaone Stream Conservation Area Tairawhiti W19007				
Begley's Fill Scenic Reserve Bushy Knoll Road Conservation Area Cook Landing Site National Historic Reserve Eastern Coast Eastern Coast Eastern Coast Tiairawhiti W18004 Erepeti Scenic Reserve Tairawhiti W18004 Eraser's Bush Scenic Reserve Tairawhiti Tialou Tairawhiti	<u>-</u>			
Bushy Knoll Road Conservation Area Cook Landing Site National Historic Reserve East Island (Wildlife Refuge Reserve) Eastern Coast East Island (Wildlife Refuge Reserve) Eastern Coast E	,	·		
Cook Landing Site National Historic ReserveEastern CoastY1804744East Island (Wildlife Refuge Reserve)Eastern CoastZ1400846Erepeti Scenic ReserveTairawhitiW18004194Fraser's Bush Scenic ReserveTairawhitiW19030196Gray's Bush Scenic ReserveTairawhitiY18010198Hangaroa Scenic ReserveTairawhitiX18009200Henry Loisel Scenic ReserveTairawhitiZ17010202Herenga Scenic ReserveEastern CoastZ1500148Heruiwi Conservation AreaTe UreweraV1850180Hick's Bay Boat Ramp ReserveEastern CoastZ1400250Hick's Bay Conservation AreaEastern CoastZ1400152Hine Rae Historic ReserveWaioekaW16508116Hurumua Nature ReserveWestern CoastW1550816Hurumua Nature ReserveTairawhitiW19046204Jobson's Swamp Wildlife ReserveSouthern CoastX1902064Kaitawa Conservation AreaTe UreweraW1800882Kakariki Conservation AreaTairawhitiW19042206Kakariki Scenic ReserveTairawhitiW19013208Kapuarangi Conservation AreaRaukumaraX14008186Kumi Conservation AreaRaukumaraX14008186Lakes Rotoroa & Lake Rotongaio Conservation AreaRaukumaraX14009188Long Point Conservation AreaRaukumaraX14009188Long Po				
East Island (Wildlife Refuge Reserve) Eastern Coast Z14008 46 Frepeti Scenic Reserve Tairawhiti W18004 194 Fraser's Bush Scenic Reserve Tairawhiti W19030 196 Gray's Bush Scenic Reserve Tairawhiti W19030 198 Hangaroa Scenic Reserve Tairawhiti X18009 200 Henry Loisel Scenic Reserve Tairawhiti Z17010 202 Hernga Scenic Reserve Eastern Coast Z15001 48 Heruiwi Conservation Area Te Urewera V18501 80 Hick's Bay Boat Ramp Reserve Eastern Coast Z14002 50 Hick's Bay Conservation Area Eastern Coast Z14001 52 Hine Rae Historic Reserve Waioeka W16508 116 Hurumua Nature Reserve Waioeka W16508 116 Hurumua Nature Reserve Tairawhiti W19046 204 Jobson's Swamp Wildlife Reserve Southern Coast X19020 64 Kaitawa Conservation Area Te Urewera W1800 82 Kakariki Conservation Area Te Urewera W1800 82 Kakariki Scenic Reserve Tairawhiti W19042 206 Kakariki Scenic Reserve Tairawhiti W19042 206 Kakariki Scenic Reserve Tairawhiti W19013 208 Kapuarangi Conservation Area Raukumara X15012 184 Kopuapounamu Conservation Area Raukumara X15012 184 Kopuapounamu Conservation Area Raukumara X15012 184 Kopuapounamu Conservation Area Raukumara X14009 188 Long Point Conservation Area Tairawhiti W19004 212 Lakes Rotoroa & Lake Rotongaio Conservation Area Raukumara X1009 188 Long Point Conservation Area Tairawhiti W19004 212 Makaramea Scenic Reserve Tairawhiti W1900 216 Makaramea Scenic Reserve Tairawhiti W1900 216 Makaramea Scenic Reserve Tairawhiti W1900 224 Mangaone Caves Scenic Reserve Tairawhiti W1900 224 Mangaone Conservation Area Tairawhiti W1900 224 Mangaone Conservation Area Tairawhiti W1900 224 Mangaone Stream Bed Tairawhiti W1900 224 Mangaone Stream Bed Tairawhiti W1900 224 Mangaone Stream Conservation Area Tairawhiti W1900 224 Mangaone Stream Conservation Area Tairawhiti W1900 224 Mangaone Stream Conservation Area Tairawhiti W1900 223 Mangawharangi Scenic Re	· · · · · · · · · · · · · · · · · · ·			
Frepeti Scenic Reserve Tairawhiti W18004 194 Fraser's Bush Scenic Reserve Tairawhiti W19030 196 Gray's Bush Scenic Reserve Tairawhiti W19010 198 Hangaroa Scenic Reserve Tairawhiti X18009 200 Henry Loisel Scenic Reserve Tairawhiti X18009 200 Herny Loisel Scenic Reserve Tairawhiti Z17010 202 Herenga Scenic Reserve Eastern Coast Z15001 48 Heruiwi Conservation Area Te Urewera V18501 80 Hick's Bay Boat Ramp Reserve Eastern Coast Z14002 50 Hick's Bay Conservation Area Eastern Coast Z14001 52 Hine Rae Historic Reserve Waioeka W16508 116 Huntress Creek Conservation Area Western Coast W15508 16 Hurumua Nature Reserve Tairawhiti W19046 204 Jobson's Swamp Wildlife Reserve Southern Coast X19020 64 Kaitawa Conservation Area Te Urewera W18008 82 Kakariki Conservation Area Te Urewera W18008 82 Kakariki Scenic Reserve Tairawhiti W19042 206 Kakariki Scenic Reserve Tairawhiti W19042 206 Kakariki Scenic Reserve Tairawhiti W19013 208 Kapuarangi Conservation Area Raukumara X15012 184 Kopuapounamu Conservation Area Raukumara Y14008 186 Kumi Conservation Area Raukumara Y14008 186 Kumi Conservation Area Tairawhiti W19007 210 Lakes Rotoroa & Lake Rotongaio Conservation Area Raukumara Z14009 188 Long Point Conservation Area Raukumara Z14009 188 Long Point Conservation Area Tairawhiti W19008 214 Mahia Peninsula Scenic Reserve Tairawhiti W19008 214 Mahia Peninsula Scenic Reserve Tairawhiti W19008 214 Makaramea Scenic Reserve Tairawhiti W19008 220 Mangaone Caves Scenic Reserve Tairawhiti W19007 226 Mangaone Conservation Area Tairawhiti W19007 226 Mangaone Stream Bed Tairawhiti W19007 226 Mangaone Stream Conservation Area Tairawhiti W19005 228 Mangaone Stream Conservation Area Tairawhiti W19005 228 Mangaone Conservation Area Tairawhiti W19005 238 Mangararen Scenic Reserve Tairawhiti W19005 234	-			
Fraser's Bush Scenic Reserve Gray's Bush Scenic Reserve Tairawhiti Ty18010 198 Hangaroa Scenic Reserve Tairawhiti Ty18010 198 Hangaroa Scenic Reserve Tairawhiti Ty18010 200 Herry Loisel Scenic Reserve Tairawhiti Ty18010 202 Herenga Scenic Reserve Tairawhiti Ty18011 202 Herenga Scenic Reserve Eastern Coast Ty15001 48 Heruiwi Conservation Area Te Urewera Ty18501 105 Hick's Bay Boat Ramp Reserve Eastern Coast Ty14002 50 Hick's Bay Conservation Area Hurumua Nature Reserve Waioeka W16508 116 Hurumua Nature Reserve Tairawhiti W19046 204 Jobson's Swamp Wildlife Reserve Southern Coast W15508 16 Hurumua Nature Reserve Touthiti W19046 204 Jobson's Swamp Wildlife Reserve Southern Coast W18501 Reserve W18001 Reserve W18001 Reserve Tairawhiti W19013 208 Kapuarangi Conservation Area Raukumara X15012 Ray Lakes Rotoroa & Lake Rotongaio Conservation Area Raukumara Ty14008 Ray Long Point Conservation Area Raukumara Ty14009 Ray Long Point Conservation Area Raukumara Conservation Area Tairawhiti W19004 212 Littleworth's Conservation Area Tairawhiti W19004 214 Mahia Peninsula Scenic Reserve Tairawhiti W19005 218 Makarama Scenic Reserve Tairawhiti W19007 226 Mangaone Conservation Area Tairawhiti W19007 226 Mangaone Stream Bed Tairawhiti W19007 226 Mangaone Stream Conservation Area Tairawhiti W19007 226 Mangaone Stream Conservation Area Tairawhiti W19007 226 Mangaone Stream Conservation Area Tairawhiti W19007 226 Mangaone Conservation Area Tairawhiti W19007 228 Mangarere Scenic Reserve Tairawhiti W19007 228 Mangarere Scenic Reserve Tairawhiti W19009 234	· · · · · · · · · · · · · · · · · · ·			
Gray's Bush Scenic Reserve Tairawhiti X18009 200 Hangaroa Scenic Reserve Tairawhiti X18009 200 Henry Loisel Scenic Reserve Tairawhiti X18009 200 Herenga Scenic Reserve Tairawhiti X18009 200 Herenga Scenic Reserve Tairawhiti X18009 200 Herenga Scenic Reserve Eastern Coast Z15001 48 Heruiwi Conservation Area Te Urewera V18501 80 Hick's Bay Boat Ramp Reserve Eastern Coast Z14002 50 Hick's Bay Conservation Area Eastern Coast Z14001 52 Hine Rae Historic Reserve Waioeka W16508 116 Huntress Creek Conservation Area Western Coast W15508 16 Hurumua Nature Reserve Tairawhiti W19046 204 Jobson's Swamp Wildlife Reserve Southern Coast X19020 64 Kaitawa Conservation Area Te Urewera W18008 82 Kakariki Conservation Area Tairawhiti W19042 206 Kakariki Scenic Reserve Tairawhiti W19013 208 Kapuarangi Conservation Area Raukumara X15012 184 Kopuapounamu Conservation Area Raukumara X15012 184 Kumi Conservation Area Raukumara Y14008 186 Kumi Conservation Area Tairawhiti W19004 212 Lakes Rotoroa & Lake Rotongaio Conservation Area Raukumara Z14009 188 Long Point Conservation Area Raukumara Z14009 188 Long Point Conservation Area Tairawhiti W19004 212 Littleworth's Conservation Area Tairawhiti W19008 214 Mahia Peninsula Scenic Reserve Tairawhiti X19007 216 Makaramea Scenic Reserve Tairawhiti X17001 220 Mangatone Caves Scenic Reserve Tairawhiti W19008 222 Mangaone Caves Scenic Reserve Tairawhiti W19007 226 Mangaone Stream Bed Tairawhiti W19007 226 Mangaone Stream Bed Tairawhiti W19005 228 Mangaone Stream Conservation Area Tairawhiti W19005 228 Mangaone Stream Conservation Area Tairawhiti X18001 232 Mangatharangi Scenic Reserve Tairawhiti X18001 232 Mangatharangi Scenic Reserve Tairawhiti X18001 232	<u>-</u>			
Hangaroa Scenic Reserve Henry Loisel Scenic Reserve Heruivi Conservation Area Hick's Bay Boat Ramp Reserve Huntura Nature Reserve Huruma Nature Reserve Hastriki Conservation Area Hoson Ar				
Henry Loisel Scenic Reserve Tairawhiti Z17010 202 Herenga Scenic Reserve Eastern Coast Z15001 48 Heruiwi Conservation Area Te Urewera V18501 80 Hick's Bay Boat Ramp Reserve Eastern Coast Z14002 50 Hick's Bay Conservation Area Eastern Coast Z14001 52 Hine Rae Historic Reserve Waiocka W16508 116 Huntress Creek Conservation Area Western Coast W15508 16 Hurumua Nature Reserve Tairawhiti W19046 204 Jobson's Swamp Wildlife Reserve Southern Coast X19020 64 Kaitawa Conservation Area Te Urewera W18008 82 Kakariki Conservation Area Tairawhiti W19042 206 Kakariki Scenic Reserve Tairawhiti W19042 206 Kakariki Scenic Reserve Tairawhiti W19013 208 Kapuarangi Conservation Area Raukumara X15012 184 Kopuapounamu Conservation Area Raukumara Y14008 186 Kumi Conservation Area Raukumara Y14008 186 Kumi Conservation Area Raukumara Z14009 188 Long Point Conservation Area Raukumara Z14009 188 Long Point Conservation Area Raukumara Z14009 188 Long Point Conservation Area Tairawhiti W19008 214 Mahia Peninsula Scenic Reserve Tairawhiti Y17002 218 Makareu Scenic Reserve Tairawhiti X17021 220 Mangaone Caves Scenic Reserve Tairawhiti X19007 226 Mangaone Stream Bed Tairawhiti W19007 226 Mangaone Stream Conservation Area Tairawhiti W19007 230 Mangathahe Conservation Area Tairawhiti X17012 230 Mangatharangi Scenic Reserve Tairawhiti X18001 232 Mangawharangi Scenic Reserve Tairawhiti X18001 232				
Herenga Scenic Reserve Heruiwi Conservation Area Heruiwi Conservation Area Hick's Bay Boat Ramp Reserve Hick's Bay Conservation Area Hick's Bay Conservation Area Hick's Bay Conservation Area Hine Rae Historic Reserve Hine Rae Historic Reserve Waioeka Hine Rae Historic Reserve Waioeka W16508 Huntress Creek Conservation Area Western Coast W15508 Hurumua Nature Reserve Tairawhiti W19046 U04 Jobson's Swamp Wildlife Reserve Southern Coast W15008 Rakariki Conservation Area Te Urewera W18008 Rakariki Conservation Area Tairawhiti W19042 U06 Kakariki Scenic Reserve Tairawhiti W19013 U08 Kapuarangi Conservation Area Raukumara X15012 Rayuarangi Conservation Area Raukumara X15012 Rayuarangi Conservation Area Raukumara X14008 Rayuarangi Conservation Area Raukumara X14008 Rayuarangi Conservation Area Raukumara X14009 Rayuarangi Conservation Area Raukumara Z14009 Rayuarangi Conservation Area Raukumara Tairawhiti W19004 Z12 Littleworth's Conservation Area Raukumara Z14009 Rayuarangi Conservation Area Raukumara Tairawhiti W19004 Z12 Littleworth's Conservation Area Raukumara Tairawhiti W19008 Z14 Mahia Peninsula Scenic Reserve Tairawhiti X17021 Z18 Makaramea Scenic Reserve Tairawhiti X17021 Z20 Mangaone Caves Scenic Reserve Tairawhiti X19007 Z26 Mangaone Stream Bed Tairawhiti W19005 Z28 Mangaone Stream Bed Tairawhiti X17012 Z30 Mangatahae Conservation Area Tairawhiti X17012 Z30 Mangatahae Conservation Area Tairawhiti X17012 Z30 Mangatahae Conservation Area	-			
Heruiwi Conservation Area Hick's Bay Boat Ramp Reserve Eastern Coast Eas	•			
Hick's Bay Boat Ramp Reserve Eastern Coast Z14002 50 Hick's Bay Conservation Area Eastern Coast Z14001 52 Hine Rae Historic Reserve Waioeka W16508 116 Huntress Creek Conservation Area Western Coast W15508 16 Hurumua Nature Reserve Tairawhiti W19046 204 Jobson's Swamp Wildlife Reserve Southern Coast X19020 64 Kaitawa Conservation Area Te Urewera W18008 82 Kakariki Conservation Area Tairawhiti W19042 206 Kakariki Scenic Reserve Tairawhiti W19013 208 Kapuarangi Conservation Area Raukumara X15012 184 Kopuapounamu Conservation Area Raukumara Y14008 186 Kumi Conservation Area Raukumara Y14008 186 Kumi Conservation Area Tairawhiti W19004 212 Littleworth's Conservation Area Raukumara Z14009 188 Long Point Conservation Area Raukumara Z14009 188 Long Point Conservation Area Southern Coast X20001 66 Lower Waiau Conservation Area Tairawhiti W19008 214 Mahia Peninsula Scenic Reserve Tairawhiti Y20001 216 Makaramea Scenic Reserve Tairawhiti X17021 220 Mangaone Caves Scenic Reserve Tairawhiti W19008 222 Mangaone Conservation Area Tairawhiti W19007 226 Mangaone Stream Bed Tairawhiti W19007 226 Mangaone Stream Bed Tairawhiti W19005 228 Mangarere Scenic Reserve Tairawhiti X17012 230 Mangatahae Conservation Area Tairawhiti X18001 232 Mangadwharangi Scenic Reserve Tairawhiti X18001 232 Mangadwharangi Scenic Reserve Tairawhiti X18001 232				
Hick's Bay Conservation Area Hine Rae Historic Reserve Waioeka Wi6508 Huntress Creek Conservation Area Western Coast Wi5508 Hurumua Nature Reserve Tairawhiti Wi9046 Jobson's Swamp Wildlife Reserve Southern Coast Xi9020 Kaitawa Conservation Area Te Urewera Wi8008 Rakariki Conservation Area Tairawhiti Wi9042 Zo6 Kakariki Scenic Reserve Tairawhiti Wi9043 Xi5012 Xi8007 Xi8008 Xi800		Eastern Coast		
Hine Rae Historic Reserve Waioeka W16508 116 Huntress Creek Conservation Area Western Coast W15508 16 Hurumua Nature Reserve Tairawhiti W19046 204 Jobson's Swamp Wildlife Reserve Southern Coast X19020 64 Kaitawa Conservation Area Te Urewera W18008 82 Kakariki Conservation Area Tairawhiti W19042 206 Kakariki Scenic Reserve Tairawhiti W19013 208 Kapuarangi Conservation Area Raukumara X15012 184 Kopuapounamu Conservation Area Raukumara Y14008 186 Kumi Conservation Area Raukumara Y14008 186 Kumi Conservation Area Tairawhiti W19007 210 Lakes Rotoroa & Lake Rotongaio Conservation Area Tairawhiti W19004 212 Littleworth's Conservation Area Raukumara Z14009 188 Long Point Conservation Area Raukumara Z14009 188 Long Point Conservation Area Tairawhiti W19008 214 Mahia Peninsula Scenic Reserve Tairawhiti Y20001 216 Makaramea Scenic Reserve Tairawhiti X17002 218 Makaretu Scenic Reserve Tairawhiti X17001 220 Mangaone Caves Scenic Reserve Tairawhiti W19008 224 Mangaone Conservation Area Tairawhiti W19001 224 Mangaone Stream Bed Tairawhiti W19007 226 Mangaone Stream Bed Tairawhiti W19007 226 Mangaone Stream Conservation Area Tairawhiti W19007 226 Mangarere Scenic Reserve Tairawhiti X17012 230 Mangatahae Conservation Area Tairawhiti X17012 230 Mangatahae Conservation Area Tairawhiti X18001 232 Mangawharangi Scenic Reserve Tairawhiti X18001 232				
Huntress Creek Conservation Area Hurumua Nature Reserve Tairawhiti W19046 204 Jobson's Swamp Wildlife Reserve Southern Coast X19020 64 Kaitawa Conservation Area Te Urewera W18008 82 Kakariki Conservation Area Tairawhiti W19042 206 Kakariki Scenic Reserve Tairawhiti W19013 208 Kapuarangi Conservation Area Raukumara X15012 184 Kopuapounamu Conservation Area Raukumara X15012 184 Kumi Conservation Area Tairawhiti X19007 210 Lakes Rotoroa & Lake Rotongaio Conservation Area Tairawhiti W19004 212 Littleworth's Conservation Area Raukumara Z14009 188 Long Point Conservation Area Southern Coast X20001 66 Lower Waiau Conservation Area Tairawhiti W19008 214 Mahia Peninsula Scenic Reserve Tairawhiti Y17002 218 Makaramae Scenic Reserve Tairawhiti X19008 222 Mangaone Caves Scenic Reserve Tairawhiti W19007 226 Mangaone Stream Bed Tairawhiti W19007 226 Mangaone Stream Bed Tairawhiti W19005 228 Mangarere Scenic Reserve Tairawhiti X17012 230 Mangatahae Conservation Area Tairawhiti X18001 232 Mangawharangi Scenic Reserve Tairawhiti X18001 232 Mangawharangi Scenic Reserve		Waioeka		116
Jobson's Swamp Wildlife Reserve Kaitawa Conservation Area Te Urewera W18008 82 Kakariki Conservation Area Tairawhiti W19042 206 Kakariki Scenic Reserve Tairawhiti W19013 208 Kapuarangi Conservation Area Raukumara X15012 184 Kopuapounamu Conservation Area Raukumara X15012 184 Kopuapounamu Conservation Area Raukumara X19007 210 Lakes Rotoroa & Lake Rotongaio Conservation Area Tairawhiti W19004 212 Littleworth's Conservation Area Raukumara Z14009 188 Long Point Conservation Area Southern Coast X20001 66 Lower Waiau Conservation Area Tairawhiti W19008 214 Mahia Peninsula Scenic Reserve Tairawhiti Y20001 216 Makaramea Scenic Reserve Tairawhiti X17002 218 Makaretu Scenic Reserve Tairawhiti X17021 220 Mangaone Caves Scenic Reserve Tairawhiti W19008 222 Mangaone Conservation Area Tairawhiti W19007 226 Mangaone Stream Bed Tairawhiti W19007 226 Mangaone Stream Conservation Area Tairawhiti X17012 230 Mangatahae Conservation Area Tairawhiti X18001 232 Mangawharangi Scenic Reserve Tairawhiti X18001 232	Huntress Creek Conservation Area	Western Coast		
Kaitawa Conservation AreaTe UreweraW1800882Kakariki Conservation AreaTairawhitiW19042206Kakariki Scenic ReserveTairawhitiW19013208Kapuarangi Conservation AreaRaukumaraX15012184Kopuapounamu Conservation AreaRaukumaraY14008186Kumi Conservation AreaTairawhitiX19007210Lakes Rotoroa & Lake Rotongaio Conservation AreaTairawhitiW19004212Littleworth's Conservation AreaRaukumaraZ14009188Long Point Conservation AreaSouthern CoastX2000166Lower Waiau Conservation AreaTairawhitiW19008214Mahia Peninsula Scenic ReserveTairawhitiY20001216Makaramea Scenic ReserveTairawhitiX17002218Makaretu Scenic ReserveTairawhitiX17021220Mangaone Caves Scenic ReserveTairawhitiX19008222Mangaone Stream BedTairawhitiW19001224Mangaone Stream Conservation AreaTairawhitiW19007226Mangaone Stream Conservation AreaTairawhitiX17012230Mangatahae Conservation AreaTairawhitiX18001232Mangawharangi Scenic ReserveTairawhitiW19039234	Hurumua Nature Reserve	Tairawhiti	W19046	204
Kakariki Conservation AreaTairawhitiW19042206Kakariki Scenic ReserveTairawhitiW19013208Kapuarangi Conservation AreaRaukumaraX15012184Kopuapounamu Conservation AreaRaukumaraY14008186Kumi Conservation AreaTairawhitiX19007210Lakes Rotoroa & Lake Rotongaio Conservation AreaTairawhitiW19004212Littleworth's Conservation AreaRaukumaraZ14009188Long Point Conservation AreaSouthern CoastX2000166Lower Waiau Conservation AreaTairawhitiW19008214Mahia Peninsula Scenic ReserveTairawhitiY20001216Makaramea Scenic ReserveTairawhitiX17022218Makaretu Scenic ReserveTairawhitiX17021220Mangaone Caves Scenic ReserveTairawhitiW19008222Mangaone Stream BedTairawhitiW19007226Mangaone Stream Conservation AreaTairawhitiW19005228Mangarere Scenic ReserveTairawhitiX17012230Mangatahae Conservation AreaTairawhitiX18001232Mangawharangi Scenic ReserveTairawhitiW19039234	Jobson's Swamp Wildlife Reserve	Southern Coast	X19020	64
Kakariki Scenic ReserveTairawhitiW19013208Kapuarangi Conservation AreaRaukumaraX15012184Kopuapounamu Conservation AreaRaukumaraY14008186Kumi Conservation AreaTairawhitiX19007210Lakes Rotoroa & Lake Rotongaio Conservation AreaTairawhitiW19004212Littleworth's Conservation AreaRaukumaraZ14009188Long Point Conservation AreaSouthern CoastX2000166Lower Waiau Conservation AreaTairawhitiW19008214Mahia Peninsula Scenic ReserveTairawhitiY20001216Makaramea Scenic ReserveTairawhitiX17002218Makaretu Scenic ReserveTairawhitiX17021220Mangaone Caves Scenic ReserveTairawhitiX19008222Mangaone Stream BedTairawhitiW19001224Mangaone Stream Conservation AreaTairawhitiW19007226Mangarere Scenic ReserveTairawhitiX17012230Mangatahae Conservation AreaTairawhitiX18001232Mangawharangi Scenic ReserveTairawhitiW19039234	Kaitawa Conservation Area	Te Urewera	W18008	82
Kapuarangi Conservation AreaRaukumaraX15012184Kopuapounamu Conservation AreaRaukumaraY14008186Kumi Conservation AreaTairawhitiX19007210Lakes Rotoroa & Lake Rotongaio Conservation AreaTairawhitiW19004212Littleworth's Conservation AreaRaukumaraZ14009188Long Point Conservation AreaSouthern CoastX2000166Lower Waiau Conservation AreaTairawhitiW19008214Mahia Peninsula Scenic ReserveTairawhitiY20001216Makaramea Scenic ReserveTairawhitiX17002218Makaretu Scenic ReserveTairawhitiX17021220Mangaone Caves Scenic ReserveTairawhitiX19008222Mangaone Stream BedTairawhitiW19001224Mangaone Stream Conservation AreaTairawhitiW19005228Mangarere Scenic ReserveTairawhitiX17012230Mangatahae Conservation AreaTairawhitiX18001232Mangawharangi Scenic ReserveTairawhitiW19039234	Kakariki Conservation Area	Tairawhiti	W19042	206
Kopuapounamu Conservation AreaRaukumaraY14008186Kumi Conservation AreaTairawhitiX19007210Lakes Rotoroa & Lake Rotongaio Conservation AreaTairawhitiW19004212Littleworth's Conservation AreaRaukumaraZ14009188Long Point Conservation AreaSouthern CoastX2000166Lower Waiau Conservation AreaTairawhitiW19008214Mahia Peninsula Scenic ReserveTairawhitiY20001216Makaramea Scenic ReserveTairawhitiX17002218Makaretu Scenic ReserveTairawhitiX17021220Mangaone Caves Scenic ReserveTairawhitiX19008222Mangaone Stream BedTairawhitiW19001224Mangaone Stream Conservation AreaTairawhitiW19007226Mangarere Scenic ReserveTairawhitiX17012230Mangathae Conservation AreaTairawhitiX18001232Mangawharangi Scenic ReserveTairawhitiW19039234	Kakariki Scenic Reserve	Tairawhiti	W19013	208
Kumi Conservation AreaTairawhitiX19007210Lakes Rotoroa & Lake Rotongaio Conservation AreaTairawhitiW19004212Littleworth's Conservation AreaRaukumaraZ14009188Long Point Conservation AreaSouthern CoastX2000166Lower Waiau Conservation AreaTairawhitiW19008214Mahia Peninsula Scenic ReserveTairawhitiY20001216Makaramea Scenic ReserveTairawhitiX17002218Makaretu Scenic ReserveTairawhitiX17021220Mangaone Caves Scenic ReserveTairawhitiX19008222Mangaone Stream BedTairawhitiW19001224Mangaone Stream Conservation AreaTairawhitiW19007226Mangarere Scenic ReserveTairawhitiW19005228Mangatahae Conservation AreaTairawhitiX17012230Mangawharangi Scenic ReserveTairawhitiX18001232Mangawharangi Scenic ReserveTairawhitiW19039234	Kapuarangi Conservation Area	Raukumara	X15012	184
Lakes Rotoroa & Lake Rotongaio Conservation Area Littleworth's Conservation Area Raukumara Rauku	Kopuapounamu Conservation Area	Raukumara	Y14008	186
Littleworth's Conservation Area Long Point Conservation Area Southern Coast X20001 66 Lower Waiau Conservation Area Tairawhiti W19008 214 Mahia Peninsula Scenic Reserve Tairawhiti Y20001 216 Makaramea Scenic Reserve Tairawhiti Y17002 218 Makaretu Scenic Reserve Tairawhiti X17021 220 Mangaone Caves Scenic Reserve Tairawhiti X19008 222 Mangaone Conservation Area Tairawhiti W19001 224 Mangaone Stream Bed Tairawhiti W19007 226 Mangaone Stream Conservation Area Tairawhiti W19005 228 Mangarere Scenic Reserve Tairawhiti X17012 230 Mangatahae Conservation Area Tairawhiti X18001 232 Mangawharangi Scenic Reserve Tairawhiti W19039 234	Kumi Conservation Area	Tairawhiti	X19007	210
Littleworth's Conservation Area Long Point Conservation Area Southern Coast X20001 66 Lower Waiau Conservation Area Tairawhiti W19008 214 Mahia Peninsula Scenic Reserve Tairawhiti Y20001 216 Makaramea Scenic Reserve Tairawhiti Y17002 218 Makaretu Scenic Reserve Tairawhiti X17021 220 Mangaone Caves Scenic Reserve Tairawhiti X19008 222 Mangaone Conservation Area Tairawhiti W19001 224 Mangaone Stream Bed Tairawhiti W19007 226 Mangaone Stream Conservation Area Tairawhiti W19005 228 Mangarere Scenic Reserve Tairawhiti X17012 230 Mangatahae Conservation Area Tairawhiti X18001 232 Mangawharangi Scenic Reserve Tairawhiti W19039 234	Lakes Rotoroa & Lake Rotongaio Conservation Area	Tairawhiti	W19004	212
Lower Waiau Conservation AreaTairawhitiW19008214Mahia Peninsula Scenic ReserveTairawhitiY20001216Makaramea Scenic ReserveTairawhitiY17002218Makaretu Scenic ReserveTairawhitiX17021220Mangaone Caves Scenic ReserveTairawhitiX19008222Mangaone Conservation AreaTairawhitiW19001224Mangaone Stream BedTairawhitiW19007226Mangaone Stream Conservation AreaTairawhitiW19005228Mangarere Scenic ReserveTairawhitiX17012230Mangatahae Conservation AreaTairawhitiX18001232Mangawharangi Scenic ReserveTairawhitiW19039234	Littleworth's Conservation Area	Raukumara	Z14009	188
Mahia Peninsula Scenic ReserveTairawhitiY20001216Makaramea Scenic ReserveTairawhitiY17002218Makaretu Scenic ReserveTairawhitiX17021220Mangaone Caves Scenic ReserveTairawhitiX19008222Mangaone Conservation AreaTairawhitiW19001224Mangaone Stream BedTairawhitiW19007226Mangaone Stream Conservation AreaTairawhitiW19005228Mangarere Scenic ReserveTairawhitiX17012230Mangatahae Conservation AreaTairawhitiX18001232Mangawharangi Scenic ReserveTairawhitiW19039234	Long Point Conservation Area	Southern Coast	X20001	66
Makaramea Scenic ReserveTairawhitiY17002218Makaretu Scenic ReserveTairawhitiX17021220Mangaone Caves Scenic ReserveTairawhitiX19008222Mangaone Conservation AreaTairawhitiW19001224Mangaone Stream BedTairawhitiW19007226Mangaone Stream Conservation AreaTairawhitiW19005228Mangarere Scenic ReserveTairawhitiX17012230Mangatahae Conservation AreaTairawhitiX18001232Mangawharangi Scenic ReserveTairawhitiW19039234	Lower Waiau Conservation Area	Tairawhiti	W19008	214
Makaretu Scenic ReserveTairawhitiX17021220Mangaone Caves Scenic ReserveTairawhitiX19008222Mangaone Conservation AreaTairawhitiW19001224Mangaone Stream BedTairawhitiW19007226Mangaone Stream Conservation AreaTairawhitiW19005228Mangarere Scenic ReserveTairawhitiX17012230Mangatahae Conservation AreaTairawhitiX18001232Mangawharangi Scenic ReserveTairawhitiW19039234	Mahia Peninsula Scenic Reserve	Tairawhiti	Y20001	216
Mangaone Caves Scenic ReserveTairawhitiX19008222Mangaone Conservation AreaTairawhitiW19001224Mangaone Stream BedTairawhitiW19007226Mangaone Stream Conservation AreaTairawhitiW19005228Mangarere Scenic ReserveTairawhitiX17012230Mangatahae Conservation AreaTairawhitiX18001232Mangawharangi Scenic ReserveTairawhitiW19039234	Makaramea Scenic Reserve	Tairawhiti	Y17002	218
Mangaone Conservation AreaTairawhitiW19001224Mangaone Stream BedTairawhitiW19007226Mangaone Stream Conservation AreaTairawhitiW19005228Mangarere Scenic ReserveTairawhitiX17012230Mangatahae Conservation AreaTairawhitiX18001232Mangawharangi Scenic ReserveTairawhitiW19039234	Makaretu Scenic Reserve	Tairawhiti	X17021	220
Mangaone Stream BedTairawhitiW19007226Mangaone Stream Conservation AreaTairawhitiW19005228Mangarere Scenic ReserveTairawhitiX17012230Mangatahae Conservation AreaTairawhitiX18001232Mangawharangi Scenic ReserveTairawhitiW19039234	Mangaone Caves Scenic Reserve	Tairawhiti	X19008	222
Mangaone Stream Conservation AreaTairawhitiW19005228Mangarere Scenic ReserveTairawhitiX17012230Mangatahae Conservation AreaTairawhitiX18001232Mangawharangi Scenic ReserveTairawhitiW19039234	Mangaone Conservation Area	Tairawhiti	W19001	224
Mangarere Scenic ReserveTairawhitiX17012230Mangatahae Conservation AreaTairawhitiX18001232Mangawharangi Scenic ReserveTairawhitiW19039234	Mangaone Stream Bed	Tairawhiti	W19007	226
Mangatahae Conservation AreaTairawhitiX18001232Mangawharangi Scenic ReserveTairawhitiW19039234	Mangaone Stream Conservation Area	Tairawhiti	W19005	228
Mangawharangi Scenic Reserve Tairawhiti W19039 234	Mangarere Scenic Reserve	Tairawhiti	X17012	230
Marawaiwai Scenic Reserve Waioeka W16506 118	-			
	Marawaiwai Scenic Reserve	Waioeka	W16506	118

Matapapa Recreation Reserve	Western Coast	Y14005	18
Matawai Conservation Area	Tairawhiti	X17008	236
Matawhero Wildlife Management Reserve	Tairawhiti	Y18007	238
Meremere Conservation Area	Waioeka	X16006	120
Meremere Hill Scenic Reserve	Waioeka	X16007	122
Miromiro Conservation Area	Te Urewera	W18011	84
Maulder's Conservation Area	Tairawhiti	W19040	240
Moanui Conservation Area	Tairawhiti	X17001	242
Mohaka River Scenic Reserve	Tairawhiti	W19029	244
	Tairawhiti	X19009	246
Morere Springs Recreation Reserve			
Morere Springs Scenic Reserve	Tairawhiti	X19011	248
Motu Scenic Reserve	Tairawhiti	X16018	250
Mullanies Conservation Area	Raukumara	Z14006	190
Ngamotu Wildlife Management Reserve	Southern Coast	X19017	68
Norma Leonie Shelton Scenic Reserve	Tairawhiti	Z17009	252
Northern Urewera Conservation Area	Te Urewera	W16519	86
Nuhiti Q Scenic Reserve	Tairawhiti	Z16017	254
Okitu Bush Scenic Reserve	Eastern Coast	Y18070	54
Okui Conservation Area	Te Urewera	V17501	88
Onepoto Conservation Area	Te Urewera	W18006	90
Onepoto Dump	Te Urewera	W18014	92
Opape Scenic Reserve	Waioeka	X15011	124
Opoutama Sections	Southern Coast	X19025	70
Ormond Conservation Area	Tairawhiti	Y17005	256
Ormond Kohi Bush Recreation Reserve	Tairawhiti	Y18008	258
Oroi Scenic Reserve			
	Western Coast	X15007	20
Otara River Conservation Area	Waioeka	W15531	128
Otara River Conservation Area	Waioeka	X15008	126
Otara River Conservation Area	Waioeka	X16001	130
Otara River Soil Conservation Area	Waioeka	X15009	132
Otoko Conservation Area	Tairawhiti	X17015	260
Otoko Scenic Reserve	Tairawhiti	X17016	262
Otoko Walkway	Tairawhiti	X17017	264
Painga Conservation Area	Tairawhiti	W18003	266
Pakaturi Conservation Area	Tairawhiti	Y16003	268
Pakihi Conservation Area	Waioeka	X16003	134
Pakihi Stream Conservation Area	Waioeka	X16005	136
Pakowhai Scenic Reserve	Tairawhiti	Y18084	270
Panekirikiri Conservation Area	Te Urewera	W18005	94
Papatu Scenic Reserve	Tairawhiti	X17010	272
Paraheka Scenic Reserve	Tairawhiti	Y17001	274
Pihanui Conservation Area (With W19016)	Tairawhiti	W19015	276
,			276
Pihanui Conservation Area (With W19015)	Tairawhiti	W19016	
Pittar's Conservation Area	Southern Coast	W19041	72
Puha Conservation Area	Tairawhiti	Y17003	278
Pukeamaru Scenic Reserve	Raukumara	Z14003	192
Putere Scenic Reserve	Tairawhiti	W19003	280
Rakaukaka Scenic Reserve	Tairawhiti	Y18080	282
Rakauroa Scenic Reserve	Tairawhiti	X17009	284
Raparapaririki Conservation Area (With Y15005)	Raukumara	¥15001	194
Raparapaririki Conservation Area (With Y15001)	Raukumara	Y15005	194
Raparapaririki Conservation Area	Raukumara	Y15007	196
Raukumara Conservation Park	Raukumara	Y15	198
Raupunga Scenic Reserve	Tairawhiti	W19020	286
Transparien property	T WIEW 17 IIIPI	11 17020	~00

Rawhiti Scenic Reserve		Tairawhiti	W19019	288
Rewarewa Conservation Area		Tairawhiti	W19037	290
Riwhara Conservation Area	(With W17006)	Te Urewera	W17007	104
Ruakituri Scenic Reserve	,	Tairawhiti	W18001	292
Ruatahuna Conservation Area		Te Urewera	W17004	96
Ruatahuna Conservation Area		Te Urewera	W17009	98
Ruataupare Conservation Area	(With Z15002, 003)	Eastern Coast	Z15014	42
Strathblane Scenic Reserve	(((2002)	Tairawhiti	X18004	194
Tahungatawa Scenic Reserve		Tairawhiti	X18003	296
Takaputahi Conservation Area		Waioeka	X16024	138
Te Arai Scenic Reserve		Tairawhiti	Y18083	298
Te Heru o Tureia Conservation Ar	ea	Tairawhiti	V19501	300
Te Puia Hot Springs Reserve		Tairawhiti	Z16018	302
Te Raupo Scenic Reserve		Tairawhiti	W18009	304
Te Reinga Falls Scenic Reserve		Tairawhiti	X18015	306
Te Waiti Stream Conservation Area	а	Waioeka	X16004	140
Te Urewera National Park	•	Te Urewera	W17008	100
Te Wera Bush Conservation Area		Tairawhiti	W17006	308
Te Wera Bush Conservation Area	(with W17002)	Waioeka	W17001	142
Te Wera Bush Conservation Area	(With W17001)	Waioeka	W17001	142
Tirohanga Dunes Conservation Are	` '	Western Coast	X15003	24
Tirohanga Conservation Area	, u	Western Coast	X15003	22
Toa Toa Scenic Reserve		Raukumara	X16012	144
Tokata Scenic Reserve		Western Coast	X150012	26
Tokomaru Conservation Area	and the second s	Raukumara	Y15012	202
Tukainuka Scenic Reserve	<i>f</i>	Waioeka	W16510	146
Tutaekuri Conservation Area	(With W19022)	Tairawhiti	W19021	310
Tutaekuri Conservation Area	(With W19021)	Tairawhiti	W19022	310
Tutaemaro Conservation Area	(11111 1111021)	Tairawhiti	W18017	312
Tutaetoko Scenic Reserve		Waioeka	W16520	148
Tutamoe Conservation Area		Tairawhiti	Y16002	314
Urutawa Conservation Area		Waioeka	X16023	150
Waiata Village Conservation Area		Waioeka	W16515	154
Waiatai Scenic Reserve		Tairawhiti	X19016	316
Waiau River Conservation Area		Tairawhiti	W19002	318
Waiaua Scenic Reserve		Raukumara	X15010	156
Waihi South Conservation Area		Tairawhiti	W18015	320
Waikanae Stream Conservation Are	a (With Y18036)	Eastern Coast	Y18015	56
Waikanae Stream Conservation Are	,	Eastern Coast	Y18036	56
Waikareiti Conservation Area	(With W17007)	Te Urewera	W17006	104
Waimahuru Bay Scenic Reserve	(11111 1111001)	Eastern Coast	Z16006	58
Wainui Beach Reserve		Eastern Coast	Y18073	60
Waioeka Conservation Area	(With W16509)	Waioeka	W16505	158
Waioeka Conservation Area	(With W16505)	Waioeka	W16509	158
Waioeka Conservation Area	(11111 11 10505)	Waioeka	W16517	160
Waioeka Gorge Scenic Reserve		Waioeka	W16517 W16518	164
Waioeka River Conservation Area	(With 513,514)	Waioeka	W15512	168
Waioeka River Conservation Area	(With 512,514)	Waioeka	W15512 W15513	168
Waioeka River Conservation Area	(With 512,514)	Waioeka	W15513 W15514	168
Waioeka River Control Reserve	(111111 312,313)	Waioeka	W15514 W15520	170
Waiotahi River Conservation Area		Waioeka	W15520 W16502	170
Waiotahi Scenic Reserve		Waioeka	W16502 W16501	174
Waiotahi Spit Historic Reserve		Western Coast	W15503	28
-		Western Coast	W15503 W15502	30
Waiotahi Spit Scenic Reserve		MCSICIII COASI	44 12207	JU

Waipare Redwoods Scenic Reserve	Tairawhiti	Y16004	322
Waipare Scenic Reserve	Tairawhiti	Z16014	324
Whakamahi Govt. Purpose Wildlife Refuge Reserve	Southern Coast	X19028	74
Whakarau Scenic Reserve	Tairawhiti	X17004	326
Whakaroa Scenic Reserve	Tairawhiti	Y17004	328
Whakatane River Conservation Area	Te Urewera	W16512	108
Whanarua Bay Scenic Reserve	Western Coast	Y14009	32
Wharekopae Conservation Area	Tairawhiti	X17020	330
Wharerata Hill Scenic Reserve	Tairawhiti	Y19001	332
Whinray Scenic Reserve	Tairawhiti	X16022	334
Whitikau Conservation Area	Waioeka	X16011	176
Whitikau Scenic Reserve	Waioeka	X16013	178
Willowflat Conservation Area	Tairawhiti	W19034	336

NUMERICAL INDEX OF LAND MANAGED BY THE DEPARTMENT


Number	Name	Subregion	Page
\$74 MPO4		TT	
V17501	Okui Conservation Area	Te Urewera	88
V18501	Heruiwi Conservation Area	Te Urewera	80
V19501	Te Heru o Tureia Conservation Area	Tairawhiti	300
W15502	Waiotahi Spit Scenic Reserve	Western Coast	30
W15503	Waiotahi Spit Historic Reserve	Western Coast	28
W15508	Huntress Creek Conservation Area	Western Coast	16
W15511	Apanui Gravel Pit	Raukumara	114
W15512	Waioeka River Conservation Area (With 5	•	168
W15513	•	512,514) Waioeka	168
W15514	•	512,513) Waioeka	168
W15520	Waioeka River Control Reserve	Waioeka	170
W15531	Otara River Conservation Area	Waioeka	128
W16501	Waiotahi Scenic Reserve	Waioeka	174
W16502	Waiotahi River Conservation Area	Waioeka	172
W16505	Waioeka Conservation Area (With V	W16509) Waioeka	158
W16506	Marawaiwai Scenic Reserve	Waioeka	118
W16508	Hine Rae Historic Reserve	Waioeka	116
W16509	Waioeka Conservation Area (With V	W16505) Waioeka	158
W16510	Tukainuka Scenic Reserve	Waioeka	146
W16512	Whakatane River Conservation Area	Te Urewera	108
W16515	Waiata Village Conservation Area	Waioeka	154
W16517	Waioeka Conservation Area	Waioeka	160
W16518	Waioeka Gorge Scenic Reserve	Waioeka	164
W16519	Northern Urewera Conservation Area	Te Urewera	86
W16520	Tutaetoko Scenic Reserve	Waioeka	148
W17001	Te Wera Bush Conservation Area (With W	V17002) Waioeka	142
W17002	•	W17001) Waioeka	142
W17004	Ruatahuna Conservation Area	Te Urewera	96
W17006	Waikareiti Conservation Area (With W	V17007) Te Urewera	104
W17007	Riwhara Conservation Area (With W		104
W17008	Te Urewera National Park	Te Urewera	100
W17009	Ruatahuna Conservation Area	Te Urewera	98
W18001	Ruakituri Scenic Reserve	Tairawhiti	292
W18003	Painga Conservation Area	Tairawhiti	266
W18004	Erepeti Scenic Reserve	Tairawhiti	194
W18005	Panekirikiri Conservation Area	Te Urewera	94
W18006	Onepoto Conservation Area	Te Urewera	90
W18008	Kaitawa Conservation Area	Te Urewera	82
W18009	Te Raupo Scenic Reserve	Tairawhiti	304
W18011	Miromiro Conservation Area	Te Urewera	84
W18014	Onepoto Dump	Te Urewera	92
W18015	Waihi South Conservation Area	Tairawhiti	320
W18013 W18017	Tutaemaru Conservation Area	Tairawhiti	202
W19001	Mangaone Conservation Area	Tairawhiti	202
W19001 W19002	Waiau River Conservation Area	Tanawini Tairawhiti	318
W19002 W19003	Putere Scenic Reserve		
W19003 W19004		Tairawhiti	280
	Lakes Rotoroa Lake Rotongaio Conservation		212
W19005	Mangaone Stream Conservation Area	Tairawhiti	228

33710007	Mangana Straam Dad		Tairawhiti	226
W19007	Mangaone Stream Bed Lower Waiau Conservation Area		Tairawhiti	214
W19008	Kakariki Scenic Reserve		Tairawhiti	208
W19013	Pihanui Conservation Area	(With W19016)	Tairawhiti	276
W19015	Pihanui Conservation Area	(With W19015)	Tairawhiti	276
W19016	Rawhiti Scenic Reserve	(With Wisors)	Tairawhiti	288
W19019			Tairawhiti	286
W19020	Raupunga Scenic Reserve	(With W19022)	Tairawhiti	310
W19021	Tutaekuri Conservation Area	(With W19022) (With W19021)	Tairawhiti	310
W19022	Tutaekuri Conservation Area	(WILL W19021)	Tairawhiti	190
W19027	Begley's Fill Scenic Reserve		Tairawhiti	244
W19029	Mohaka River Scenic Reserve		Tairawhiti	196
W19030	Fraser's Bush Scenic Reserve		Tairawhiti	336
W19034	Willowflat Conservation Area		Tairawhiti	186
W19036	Anaura Stream Conservation Area		Tairawhiti Tairawhiti	290
W19037	Rewarewa Conservation Area		Tairawhiti Tairawhiti	234
W19039	Mangawharangi Scenic Reserve		Tairawhiti Tairawhiti	240
W19040	Maulder's Conservation Area		Southern Coast	72
W19041	Pittar's Conservation Area			206
W19042	Kakariki Conservation Area		Tairawhiti	204
W19046	Hurumua Nature Reserve		Tairawhiti	204 26
X15001	Tokata Scenic Reserve		Western Coast	
X15003	Tirohanga Dunes Conservation Ar	ea	Western Coast	24
X15004	Tirohanga Conservation Area		Western Coast	22
X15007	Oroi Scenic Reserve		Western Coast	20
X15008	Otara River Conservation Area		Waioeka	126
X15009	Otara River Soil Conservation Are	ea	Waioeka	132
X15010	Waiaua Scenic Reserve		Raukumara	156
X15011	Opape Scenic Reserve		Waioeka	124
X15012	Kapuarangi Conservation Area		Raukumara	184
X16001	Otara River Conservation Area		Waioeka	130
X16003	Pakihi Conservation Area		Waioeka	134
X16004	Te Waiti Stream Conservation Are	ea	Waioeka	140
X16005	Pakihi Stream Conservation Area		Waioeka	136
X16006	Meremere Conservation Area		Waioeka	120
X16007	Meremere Hill Scenic Reserve		Waioeka	122
X16011	Whitikau Conservation Area		Waioeka	176
X16012	Toa Toa Scenic Reserve		Raukumara	144
X16013	Whitikau Scenic Reserve		Waioeka	178
X16018	Motu Scenic Reserve		Tairawhiti	250
X16022	Whinray Scenic Reserve		Tairawhiti	334
X16023	Urutawa Conservation Area		Waioeka	150
X16024	Takaputahi Conservation Area		Waioeka	138
X17001	Moanui Conservation Area		Tairawhiti	242
X17004	Whakarau Scenic Reserve		Tairawhiti	326
X17006	Te Wera Bush Conservation Area		Tairawhiti	308
X17008	Matawai Conservation Area		Tairawhiti	236
X17009	Rakauroa Scenic Reserve		Tairawhiti	284
X17010	Papatu Scenic Reserve		Tairawhiti	272
X17012	Mangarere Scenic Reserve		Tairawhiti	230
X17015	Otoko Conservation Area		Tairawhiti	260
X17016	Otoko Scenic Reserve		Tairawhiti	262
X17017	Otoko Walkway		Tairawhiti	264
X17020	Wharekopae Conservation Area		Tairawhiti	330
X17021	Makaretu Scenic Reserve		Tairawhiti	220

X18001	Mangatahae Conservation Area		Tairawhiti	232
X18003	Tahungatawa Scenic Reserve		Tairawhiti	296
X18004	Strathblane Scenic Reserve		Tairawhiti	194
X18008	Bushy Knoll Road Conservation Area		Tairawhiti	192
X18009	Hangaroa Scenic Reserve		Tairawhiti	200
X18015	Te Reinga Falls Scenic Reserve		Tairawhiti	306
X19007	Kumi Conservation Area		Tairawhiti	210
X19008	Mangaone Caves Scenic Reserve		Tairawhiti	222
X19009	Morere Springs Recreation Reserve		Tairawhiti	246
X19011	Morere Springs Scenic Reserve		Tairawhiti	248
X19016	Waiatai Scenic Reserve		Tairawhiti	316
X19017	Ngamotu Wildlife Management Reserve		Southern Coast	68
X19017 X19020	Jobson's Swamp Wildlife Reserve		Southern Coast	64
X19025	Opoutama Sections		Southern Coast	70
X19023 X19028	Whakamahi Wildlife Refuge Reserve		Southern Coast	70 74
X19028 X20001			Southern Coast	66
Y14005	Long Point Conservation Area Matanapa Regression Reserva			18
	Matapapa Recreation Reserve		Western Coast	
Y14008	Kopuapounamu Conservation Area		Raukumara	186
Y14009	Whanarua Bay Scenic Reserve		Western Coast	32
Y15	Raukumara Conservation Park	VE)	Raukumara	198
Y15001	Raparapaririki Conservation Area (With Y1500	•	Raukumara	194
Y15005	Raparapaririki Conservation Area (With Y1500	01)	Raukumara	194
Y15007	Raparapaririki Conservation Area		Raukumara	196
Y15008	Aorangiwai Scenic Reserve		Tairawhiti	188
Y15012	Tokomaru Conservation Area		Raukumara	202
Y16002	Tutamoe Conservation Area		Tairawhiti	314
Y16003	Pakaturi Conservation Area		Tairawhiti	268
Y16004	Waipare Redwoods Scenic Reserve		Tairawhiti	322
Y17001	Paraheka Scenic Reserve		Tairawhiti	274
Y17002	Makaramea Scenic Reserve		Tairawhiti	218
Y17003	Puha Conservation Area		Tairawhiti	278
Y17004	Whakaroa Scenic Reserve		Tairawhiti	328
Y17005	Ormond Conservation Area		Tairawhiti	256
Y18007	Matawhero Wildlife Management Reserve		Tairawhiti	238
Y18008	Ormond Kohi Bush Recreation Reserve		Tairawhiti	258
Y18010	Gray's Bush Scenic Reserve		Tairawhiti	198
Y18015	Waikanae Stream Conservation Area (With Y180	036)	Eastern Coast	56
Y18036	Waikanae Stream Conservation Area (With Y180	015)	Eastern Coast	56
Y18047	Cook Landing Site National Historic Reserve		Eastern Coast	44
Y18070	Okitu Bush Scenic Reserve		Eastern Coast	54
Y18073	Wainui Beach Reserve		Eastern Coast	60
Y18080	Rakaukaka Scenic Reserve		Tairawhiti	282
Y18083	Te Arai Scenic Reserve		Tairawhiti	298
Y18084	Pakowhai Scenic Reserve		Tairawhiti	270
Y19001	Wharerata Hill Scenic Reserve		Tairawhiti	332
Y20001	Mahia Peninsula Scenic Reserve		Tairawhiti	216
Z14001	Hick's Bay Conservation Area		Eastern Coast	52
Z14002	Hick's Bay Boat Ramp Reserve		Eastern Coast	50
Z14003	Pukeamaru Scenic Reserve		Raukumara	192
Z14006	Mullanies Conservation Area		Raukumara	190
Z14008	East Island (Wildlife Refuge Reserve)		Eastern Coast	46
Z14008 Z14009	Littleworth's Conservation Area		Raukumara	40 188
Z14009 Z15001			Eastern Coast	48
	Herenga Scenic Reserve	2 ()1/1\		
Z15002	Awanui Conservation Area (With Z15003), UI4)	Eastern Coast	42

Z15003	Ahikouka Conservation Area (V	With Z15002. 014)	Eastern Coast	42
Z15014	Ruataupare Conservation Area (V	With Z15002, 003)	Eastern Coast	42
Z16006	Waimahuru Bay Conservation Area		Eastern Coast	58
Z16014	Waipare Scenic Reserve		Tairawhiti	324
Z16015	Anaura Bay Scenic Reserve		Eastern Coast	40
Z16016	Anaura Bay Recreation Reserve		Eastern Coast	38
Z16017	Nuhiti Q Scenic Reserve		Tairawhiti	254
Z16018	Te Puia Hot Springs Reserve		Tairawhiti	302
Z17009	Norma Leone Shelton Scenic Reserve		Eastern Coast	252
Z17010	Henry Loisel Scenic Reserve		Tairawhiti	202

WESTERN COAST SUBREGION



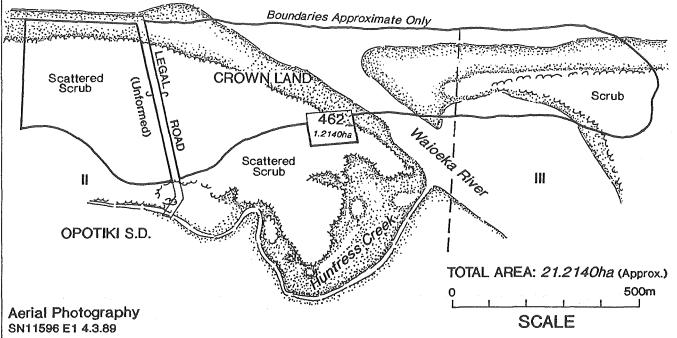
Lands Managed In The Western Coast Subregion

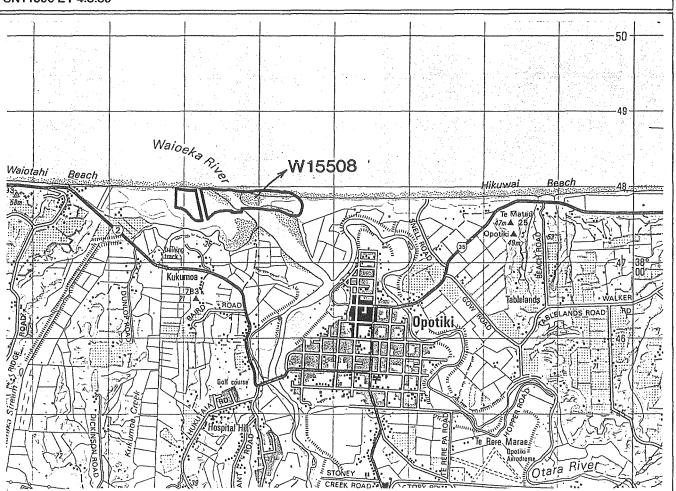
- A Huntress Creek Conservation Area
- Matapapa Recreation Reserve
- ▲ Oroi Scenic Reserve
- A Tirohanga Dunes Conservation Area
- ▲ Tirohanga Conservation Area
- ▲ Tokata Scenic Reserve
- ▲ Waiotahi Spit Historic Reserve
- Waiotahi Spit Scenic Reserve
- Whanarua Bay Scenic Reserve



Waiotahi Beach

Hikuwai Beach





HUNTRESS CREEK CONSERVATION AREA

Field Centre:

Opotiki

Inventory Ref:

W15508

Local Authority:

Opotiki DC

File Ref:

LSG080

Sub Region:

Western Coast

Area:

20.2343

Tangata Whenua:

Whakatohea

CMP:

No

Legal Description:

Allotment 462, Waiotahi Parish, and Crown Land in Blocks II and

III, Opotiki SD.

General Description:

Regenerating coastal forest, Huntress Creek wetland, coastal

ecology.

NATURAL AND HISTORIC VALUES

Coastal forest and coastal wetland with dense scrubland of ribbonwood; saltmarsh species, rushes and sedges. Conservation value '1' (Walls 1991).

Fauna include: Australasian bittern, nesting harriers, fernbirds, black-backed gulls and New Zealand dotterels (Walls 1991).

The area has cultural significance for Whakatohea. Recreational activities include fishing and whitebaiting.

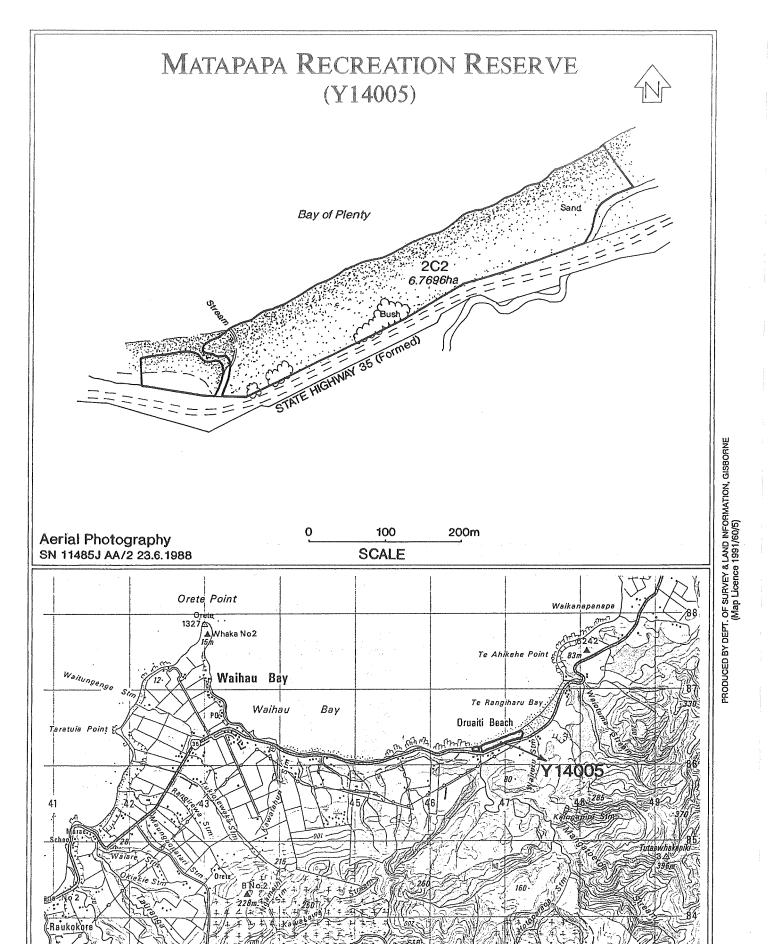
THREATS TO NATURAL AND HISTORIC VALUES

Pests include: rabbits, gorse and blackberry; whitebait are threatened by illegal take and by the presence of flood gates at the upper reaches of Huntress Creek (fish passage problems).

MANAGEMENT

Management Needs: Potential of estuary for reservation as a intertidal/marine estuarine habitat with wildlife values; statutory control as required; archaeological survey.

Management Objectives: General Ecosystems management (s.3.3.12 refers). General Species management also relevant (s.3.3.20 refers).



MATAPAPA RECREATION RESERVE

Field Centre:

Opotiki

Inventory Ref:

Y14005

Local Authority:

Opotiki DC

File Ref:

8/1005

Sub Region:

Western Coast

Area (ha):

6.7696

Tangata Whenua:

Whanau-a-Apanui

CMP:

No

Legal Description:

Part Matapapa 2C2 Block, Block VI, Whangaparaoa SD.

General Description:

Coastal dunes.

NATURAL AND HISTORIC VALUES

Coastal dunes. Details of natural and historic values unknown.

THREATS TO NATURAL AND HISTORIC VALUES

Pests include trespassing stock and horses. Other threats include recreational vehicles, motor bikes and fire.

MANAGEMENT

Management Needs: Site inspection.

Management Objectives: Primarily General Ecosystems Management (s. 3, 3, 12 refers). Compliance (s. 3, 3, 4 refers), Recreation Impacts Management (s. 3, 4, 5 refers) and Ecological Information, Survey and Monitoring (s. 3, 3, 13 refers) also relevant.

OROI SCENIC RESERVE

Field Centre:

Opotiki

Inventory Ref:

X15007

Local Authority:

Opotiki DC

File Ref:

RSN024

Sub Region:

Western Coast

Area (ha):

20.6782

Tangata Whenua:

Whakatohea

CMP:

None

Legal Description:

Lot 1 DP 5463 and Sections 1 and 2, Block 1, Waiaua SD.

General Description:

Semi-coastal forest.

NATURAL AND HISTORIC VALUES

Semi-coastal tawa, rewarewa, puriri forest; manuka, pohutukawa, kamahi, kohukohu treeland. 'Very High' botanical conservation value (Shaw 1988).

Cultural associations for Whakatohea and Ngaitama.

Recreational opportunities include bush walking.

THREATS TO NATURAL AND HISTORIC VALUES

pests include: possums, goats, domestic stock. Other threats include fire.

MANAGEMENT

Management Needs: fencing; (stock exclusion) pest control; archaeological survey, plant pest inventory.

Management Objectives: Primarily General Species (s.3.3.20 refers) and General Ecosystems Management (s.3.3.12 refers). Ecological Information, Survey and Monitoring (s.3.3.13 refers), Problem Animals (s.3.3.16 refers), Historic Places (s.3.3.7 refers), Problem Plants (s.3.3.15 refers) and Partnership (s3.2.2 refers) also relevant.

TIROHANGA CONSERVATION AREA

Field Centre:

Opotiki

Inventory Ref:

X15004

Local Authority:

Opotiki DC

File Ref:

LSO003

Sub Region:

Western Coast

Area (ha):

0.2786

Tangata Whenua:

Whakatohea

CMP:

No

Legal Description:

Allotment 405, Waioeka Parish.

General Description:

Unknown.

NATURAL AND HISTORIC VALUES

Natural and historic values unknown.

General coastal recreation opportunities.

THREATS TO NATURAL AND HISTORIC VALUES

Unknown


MANAGEMENT


Management Needs: Unknown, survey, site inspection.

Management Objectives: Ecological Information, Survey and Monitoring (s.3.3.13 refers).

Recreation Opportunities (s. 3. 4.2 refers) also relevant.

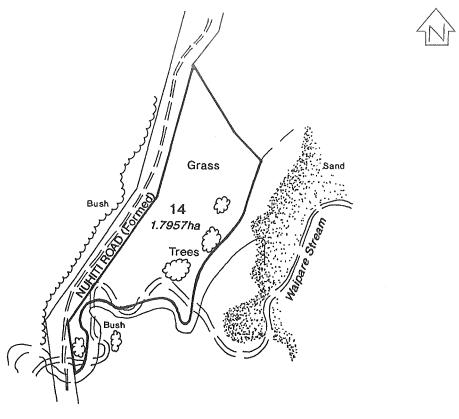
PRODUCED BY DEPT. OF SURVEY & LAND INFORMATION, GISBORNE (Map Licence 1991/60/5)



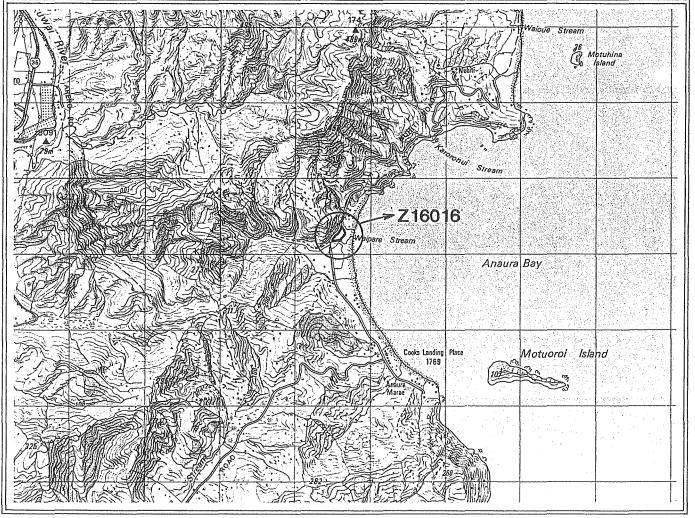


LANDS MANAGED IN THE EASTERN COAST SUBREGION

- A Ahikouka Conservation Area
- Anaura Bay Scenic Reserve
- Anaura Bay Recreation Reserve
- A Awanui Conservation Area
- A Cook Landing Site National Historic Reserve
- East Island (Wildlife Refuge Reserve)
- ▲ Herenga Scenic Reserve
- A Hick's Bay Boat Ramp Reserve
- A Hick's Bay Conservation Area
- ▲ Okitu Bush Scenic Reserve
- A Ruataupare Conservation Area
- Waikanae Stream Conservation Area
- ▲ Waimahuru Bay Scenic Reserve
- ▲ Wainui Beach Scenic Reserve



Aerial Photography SN 11585J G38 4.06.1988 0 50 100m SCALE



PRODUCED BY DEPT. OF SURVEY & LAND INFORMATION, GISBORNE (Map Licence 1991/60/5)

ANAURA BAY RECREATION RESERVE

Field Centre: Gisborne Inventory Ref: Z16016

Local Authority: Gisborne DC File Ref: 8/959

Sub Region: Eastern Coast Area (ha): 1.7957

Tangata Whenua: Ngati Whakarara; Ngati CMP: Yes (in

Hau draft)

Legal Description: Section 14, Block XVI, Tokomaru SD.

General Description: Recreation.

NATURAL AND HISTORIC VALUES

The reserve is managed primarily for its recreation value as a camping area. Most of the reserve is in pasture with a scattering of moderate sized pohutukawa.

Recreational facilities in the reserve are limited (water tank, rubbish collection) but its situation is ideal for recreational activities around the adjacent shoreline and Anaura Bay Scenic Reserve. Recreational opportunities include: freedom camping.

THREATS TO NATURAL AND HISTORIC VALUES

Pests include: thistles. Other threats include: flooding, erosion, human waste, fire.

MANAGEMENT

Management Needs: fencing; interpretation; facilities; pest control (thistle); flood and erosion control.

Management Objectives: Primarily Recreation Opportunities (s. 3. 4.2 refers) subject to General Species (s. 3. 3. 20 refers). Partnership (s3. 2.2 refers), Recreation Facilities (s. 3. 4.4 refers), Recreation Impacts Management (s. 3. 4.5 refers) and Problem Plants (s. 3. 3. 15 refers) also relevant.

ANAURA BAY SCENIC RESERVE

Field Centre:

Gisborne

Inventory Ref:

Z16015

Local Authority:

Gisborne DC

File Ref:

RSN030

Sub Region:

Eastern Coast

Area (ha):

225.3401

Tangata Whenua:

Ngati Whakarara, Ngati Hau

CMP:

Yes

Legal Description:

Sections 11-13, 15 and 16, Block XVI, Tokomaru SD.

General Description:

Primary coastal to semi-coastal forest.

NATURAL AND HISTORIC VALUES

Coastal to semi-coastal primary mixed broadleaved forest with tawa-kohekohe-puriri forest with pohutukawa. Species of particular importance are: raukumara (*Brachyglottis perdicioides*), a 'vulnerable' plant; tawhai rauriki (*Nothofagus solandri*, var. *solandri*) or black beech; and tawapou (*Planchonella costata*). 'Exceptional' botanical conservation value (Beadel 1989).

Fauna include: common bush birds and a possible 'giant gecko' (kawakaweau).

There are 16 recorded historic sites in the reserve, including: pits (Z16/12, Z16/13, Z16/47-50, Z16/53, Z16/54, Z16/56, Z16/117), midden/pits (Z16/10); pits/ditch (Z16/11); pits/terraces (Z16/16, Z16/57, Z16/113); pits/ terraces/ midden (Z16/59).

Recreational opportunities in the reserve include: walking, birdwatching and general sight-seeing. Recreational facilities include: the Anaura Bay Walkway (3.5km long, partly within Hikurangi Forest Farms private land); signage and stiles.

THREATS TO NATURAL AND HISTORIC VALUES

Pests include: goats, possums, domestic stock, cats, mustelids, thistles. There is a seasonal visitor pressure (high from December-January). Other threats include: fire.

MANAGEMENT

Management Needs: fencing (stock exclusion); possum and goat control (high priority); archaeological survey; assess management of archaeological sites; grazing; facilities (signs and styles).

Management Objectives: Primarily General Ecosystems Management ((s.3.3.12 refers)) and Recreation Opportunities (s.3.4.2 refers), subject to Historic Places (s.3.3.7 refers), General Species (s.3.3.20 refers) and Threatened Species (s.3.3.21 refers). Partnership (s.3.2.2 refers), Problems Animals (s.3.3.16 refers), and Recreation Facilities (s.3.4.4 refers) also relevant.

TIROHANGA DUNES CONSERVATION AREA

Field Centre:

Opotiki

Inventory Ref:

X15003

Local Authority:

Opotiki DC

File Ref:

LSG023

Sub Region:

Western Coast

Area (ha):

51.6400

Tangata Whenua:

Whakatohea

CMP:

None

Legal Description:

Allotments 306A, 317A and 461, Waioeka Parish and Crown Land

in Blocks III and IV, Opotiki SD.

General Description:

Dune vegetation, historic values.

NATURAL AND HISTORIC VALUES

Dunes typically covered in spinifex, shore bindweed, pohuehue and bracken. Likely to harbour native lizards and invertebrates (Walls 1991).

The area has strong associations for Whakatohea and there is a pa site nearby.

Recreational opportunities include: general beach recreation, adjacent caravan park.

The dunes have a vegetation restoration potential (Walls 1991).

THREATS TO NATURAL AND HISTORIC VALUES

Pests include: goats, domestic stock, boxthorn, marram grass, blackberry, woolly nightshade, ragwort, inkweed. Other threats include: fire, traffic encroachment from adjacent caravan park, moderate-high seasonal visitor pressure.

MANAGEMENT

Management Needs: fencing (stock exclusion); goat control; plant pest control; grazing areas (possible retirement), vegetation restoration, consideration in terms of general Opotiki coast management; adjacent use (caravan park).

Management Objectives: Primarily General Ecosystems Management (s.3.3.12 refers), Historic Places (s.3.3.7 refers), Coastal Management (s.3.3.18 refers), Problem Plants (s.3.3.15 refers). Problem Animals (s.3.3.16 refers), Consultation (s.3.2.4 refers), Recreation Opportunities (s.3.4.2 refers), 3.4.5 Recreational Impact Management (s.3.4.5 refers), Partnership (s3.2.2 refers) also relevent.

TOKATA SCENIC RESERVE

Field Centre:

Opotiki

Inventory Ref:

X15001

Local Authority:

Opotiki DC

File Ref:

RSN010

Sub Region:

Western Coast

Area (ha):

1.7705

Tangata Whenua:

Whanau-a-Apanui

CMP:

No

Legal Description:

Section 1, Block II, Tokata SD.

General Description:

Coastal forest and cliff.

NATURAL AND HISTORIC VALUES

Coastal pohutukawa, puriri, kohekohe, Olearia species forest and cliff. 'Very High' botanical conservation value (Shaw 1988).

Faunal and historic values unknown.

Recreational opportunities include fishing (white bait, kahawai, flounder) and walking.

THREATS TO NATURAL AND HISTORIC VALUES

Pests include: possums, rats, cats, gorse, domestic stock. Other threats include: fire, rubbish dumping, and seasonal visitor pressure (October-April).

MANAGEMENT

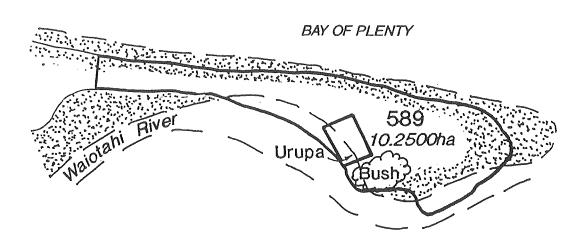
Management Needs: fencing (stock exclusion) to Motu river mouth; tracking; plant pest control (gorse eradication); possum control (moderate priority).

Management Objectives: General Species (s.3.3.20 refers) and General Ecosystems

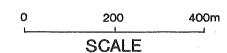
Management (s.3.3.12 refers). Problem Plants (s.3.3.15 refers) and Problem Animals
(s.3.3.16 refers). 3.4.4 rec. facilities.

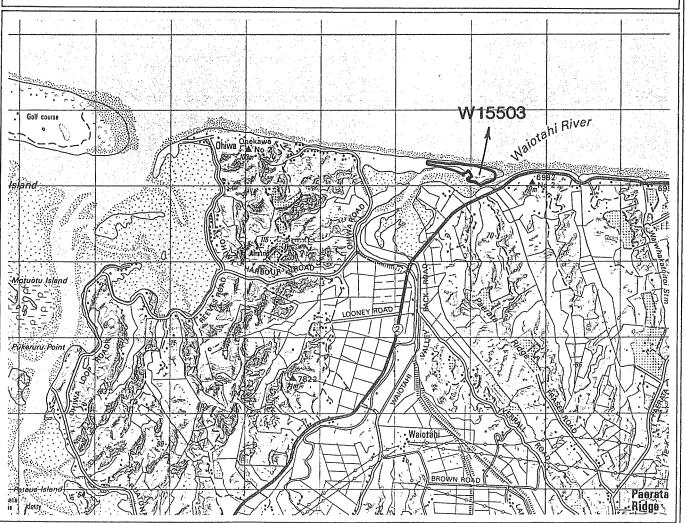
WAIOTAHI SPIT HISTORIC RESERVE (W15503)





Aerial Photography SN 11596 D1 4.3.89





WAIOTAHI SPIT HISTORIC RESERVE

Field Centre:

Opotiki

Inventory Ref:

W15503

Local Authority:

Opotiki DC

File Ref:

RSN039

Sub Region:

Western Coast

Area:

10.25

Tangata Whenua:

Whakatohea

CMP:

No

Legal Description:

Allotment 589, Waiotahi Parish.

General Description:

Archaeological sites, coastal forest, coastal ecology.

NATURAL AND HISTORIC VALUES

The reserve contains a pa site (W15/88) and a shell midden. Whakatohea have strong cultural connections to this area.

Fringe of coastal pohutukawa forest (adjacent to Waiotahi spit Scenic Reserve).

THREATS TO NATURAL AND HISTORIC VALUES

Pests include: rabbits, dogs, mustelids, gorse, blackberry, boxthorn. Other threats include: some tourist visitor pressure.

MANAGEMENT

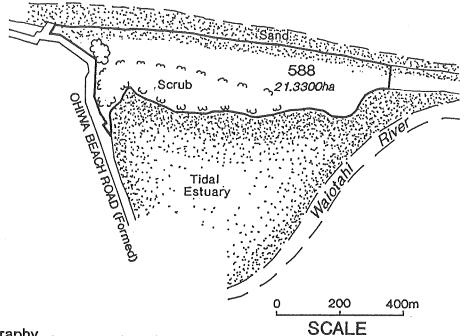
Management Needs: Survey and protection/conservation of archaeological sites; signage; pest control.

Management Objectives: Primarily Historic Places management (s. 3. 3. 7 refers). General Species management (s. 3. 3. 20 refers) also relevant.

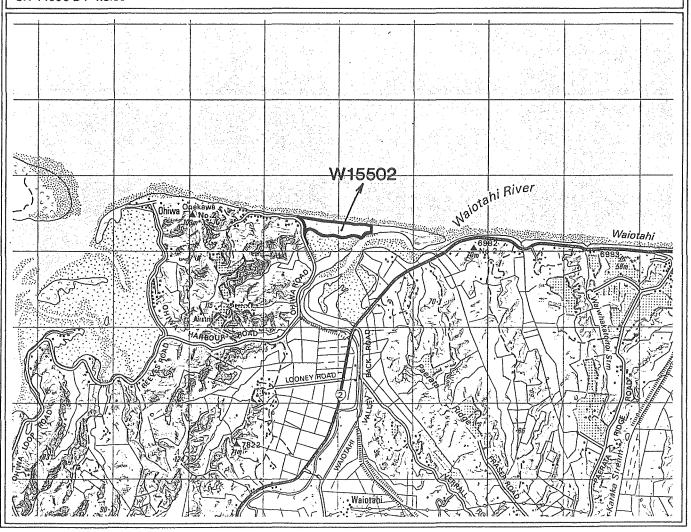
WAIOTAHI SPIT SCENIC RESERVE (W15502)



BAY OF PLENTY



Aerial Photography SN 11596 D1 4.3.89



WAIOTAHI SPIT SCENIC RESERVE

Field Centre:

Opotiki

Inventory Ref:

W15502

Local Authority:

Opotiki DC

File Ref:

RSN039

Sub Region:

Western Coast

Area:

21.3300

Tangata Whenua:

Whakatohea

CMP:

No

Legal Description:

Allotment 588, Waiotahi Parish.

General Description:

Coastal forest, coastal ecology.

NATURAL AND HISTORIC VALUES

Coastal forest with 'Very High' botanical conservation value (Shaw 1988). Includes pohutukawa, spinifex, pingao, pohuehue (Walls 1991), in an area of mud flats and sand dunes (Rasch 1989).

Dotterel breeding pairs and other shore, bush and field birds in habit the reserve which has a 'Moderate' SSWI rating (Rasch 1989).

The area has cultural significance for Whakatohea. There are adjacent pipi beds and opportunities for isolated marine recreation.

THREATS TO NATURAL AND HISTORIC VALUES

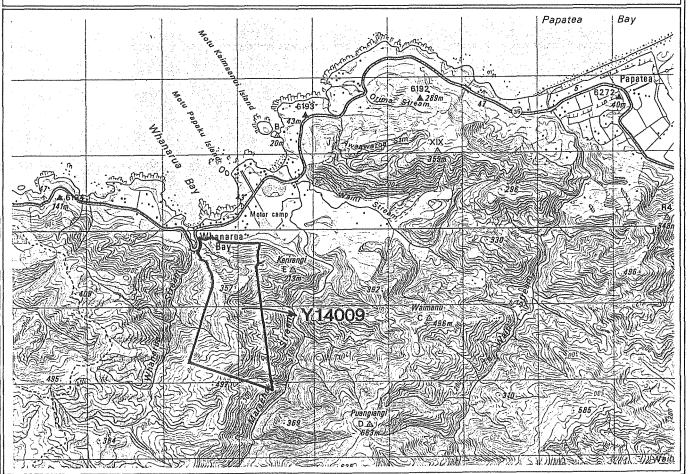
Pests include: horses, rabbits, dogs, goats, stoats, blackberry, boxthorn, gorse. There is some pressure from tourism development.

MANAGEMENT

Management Needs: Pingao planting; pest control (priority rabbit, possum, mustelid and exotic weeds); protection of New Zealand dotterel breeding sites; pohutukawa recovery; survey for archaeological sites. Royal Forest and Bird Society sign.

Management Objectives: Primarily General Species management (s.3.3.20 refers). Ecological Restoration (s.3.3.19 refers) and Pest Control (refer to s.3.3.15 and s.3.3.16) also relevant.

PRODUCED BY DEPT, OF SURVEY & LAND INFORMATION, GISBORNE (Map Licence 1991/60/5)



WHANARUA BAY SCENIC RESERVE

Field Centre:

Opotiki

Inventory Ref:

Y14009

Local Authority:

Opotiki DC

File Ref:

RSN060

Sub Region:

Western Coast

Area (ha):

148.5904

Tangata Whenua:

Whanau-a-Apanui

CMP:

No

Legal Description:

Lot 1, DP 8285, Block III, Te Kaha SD.

General Description:

Coastal to Semi-coastal forest.

NATURAL AND HISTORIC VALUES

Coastal to Semi-coastal tawa-kohekohe-kamahi forest with scattered, very large rimu and miro in a mosaic with hard beech. Zone of secondary broadleaved forest and scrub. Coastal slopes have pohutukawa emergent over puriri, tawaroa, kohekohe, karaka, nikau and occasional mangeao. The reserve is part of a priority 1 RAP (there is also an area of 20 year old radiata pine in the reserve). Long-term potential Project Crimson site.

Fauna include common bush birds, kereru, galaxiid species, shirt-jawed kokopu, giant kokopu and Hochstetter's frog.

There is a (probable) pa in the reserve (Y14/312) and also a hangi site (Y14/319). There is local interest in the history of the area.

There is potential for recreational use, featuring coastal views.

THREATS TO NATURAL AND HISTORIC VALUES

Pests include: possums, cats, mustelids, general weeds. Other threats include logging mismanagement and fire.

MANAGEMENT

Management Needs: fencing inventory; possum control (high priority); archaeological survey; pine removal; neighbouring encroachment (possible disposal of north western corner).

Management Objectives: Threatened Species (s.3.3.21 refers), General Species (s.3.3.20 refers) and General Ecosystems Management (s.3.3.12 refers). Historic Places (s.3.3.7 refers), Problem Plants (s.3.3.15 refers), Problem Animals (s.3.3.16 refers), Land Classification and Disposal (s.3.3.2 refers), Recreation Opportunities (s.3.4.2 refers) and Landscape (s.3.3.6 refers) also relevant.

· ·

AWANUI/AHIKOUKA/RUATAUPARE LANDS CONSERVATION AREAS

Field Centre:

Gisborne

Inventory Ref:

Z 1 5 0 0 2, Z 1 5 0 0 3,

Local Authority:

Gisborne DC

Z15014

Sub Region:

Eastern Coast

File Ref:

8/124

Tangata Whenua:

Ngati Porou

Area (ha):

17.5934

CMP:

No

Legal Description:

Section 9, Town of Awanui, Sections 5 and 6, Awanui

Suburban, Section 3, Block X, Waiapu SD, Part Ahikouka 2A

Block and Sections 6 and 7, Block I, Waipiro SD.

General Description:

Coastal forest.

NATURAL AND HISTORIC VALUES

Coastal forest.

Details of natural, historic and recreational values unknown.

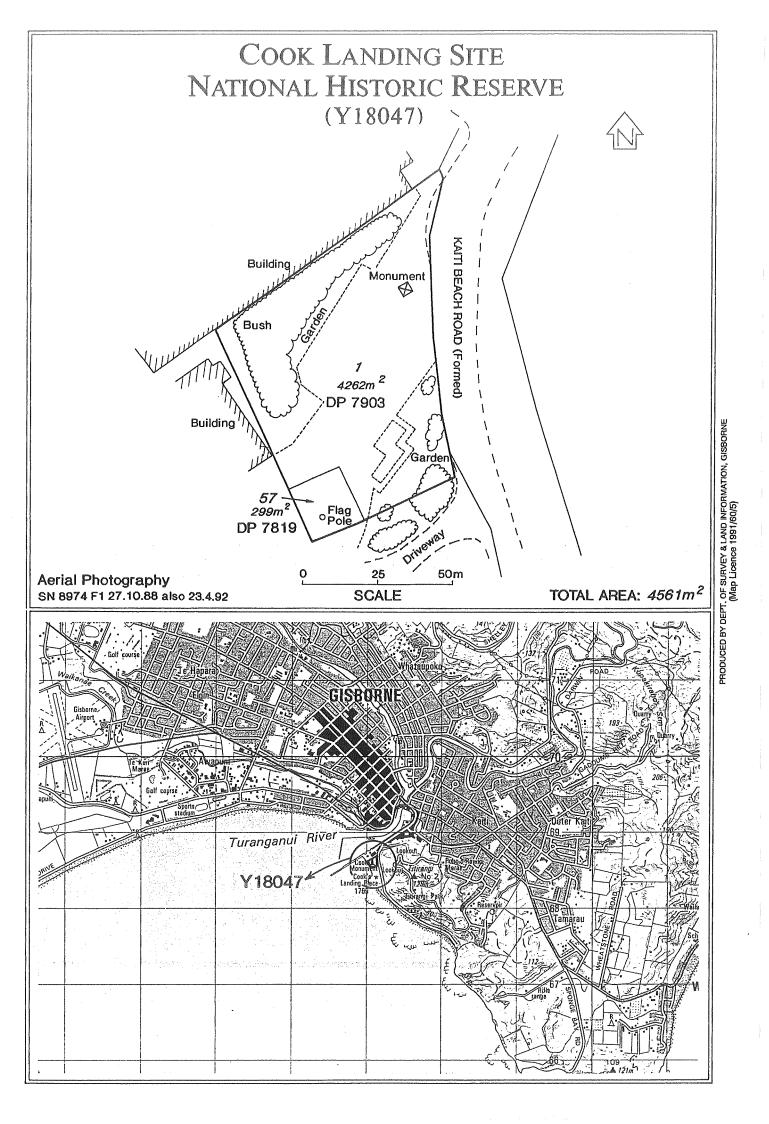
THREATS TO NATURAL AND HISTORIC VALUES

Unknown.

MANAGEMENT

Management Needs: archaeological survey; botanical and faunal survey.

Management Objectives: Primarily General Ecosystems Management (s. 3.3.12 refers) subject to Ecological Information, Survey and Monitoring (s. 3.3.13 refers).



COOK LANDING SITE NATIONAL HISTORIC RESERVE

Field Centre:

Gisborne

Inventory Ref:

Y18047

Local Authority:

Gisborne DC

File Ref:

RHS004

Sub Region:

Eastern Coast

Area (ha):

0.4561

Tangata Whenua:

Ngati Oneone

CMP:

No

Legal Description:

Lot 1 DP7903 and Lot 57 DP 7819

General Description:

History, culture.

NATURAL AND HISTORIC VALUES

This is the site of Captain Cook's first landing in New Zealand in 1769. It has plantings of species collected by Bank's.

It has a possible recorded historic site (Y18/52, midden) and the area is highly significant to Ngati Hau (of Ngati Oneone) as it is where the first meeting with Cook took place. It is the site of first meeting between two cultures.

The reserve has appeal as a tourist attraction and for general recreational users. There are spot lights, seats, a stone memorial and commemorative plaques.

THREATS TO NATURAL AND HISTORIC VALUES

Threats include: aesthetic pollution from adjacent industrial land use (logging industry) and vandalism. Visitor pressure is low-moderate.

MANAGEMENT

- Management Needs: archaeological survey; interpretation; cone of vision review; active management (according to Historic Resource Strategy); raise local and national profile of Bank's Garden (landscape plan).
- Management Objectives: Historic Places (s. 3.3.7 refers) and Recreation Opportunities (s. 3.4.2 refers). General Species (s. 3.3.20 refers), Recreation Facilities (s. 3.4.4 refers) and Statutory Advocacy (s. 3.5.3 refers) also relevant.

EAST ISLAND (WILDLIFE REFUGE RESERVE)

Field Centre:

Gisborne

Inventory Ref:

Z14008

Local Authority:

Gisborne DC

File Ref:

ISL003

Sub Region:

Eastern Coast

Area (ha):

8.0937

Tangata Whenua:

Te Whanau-a-Hunaara

CMP:

No

Legal Description:

Whangaokino Maori Block, Block XVI, East Cape SD.

General Description:

Historic, Wildlife Refuge, Coastal Vegetation, Rockland.

NATURAL AND HISTORIC VALUES

The reserve has a mixture of coastal herband shrubfield, exotic grassland and rockland. The are four species of botanical significance including: Sonchus kirkii, Senecio banksii, a prostrate form of Hebe stricta, var. macroura and the endangered Plantago spathulata, var. picta. 'Exceptional' botanical conservation value (Beadel 1989). The reserve has been designated a category 1 RAP (Regnier et al 1988).

Fauna include: sea birds such as black wing petrel, fluttering sooty shearwater, blue penguins. 'Moderate' SSWI ranking (Rasch 1989).

The island is the site of an historic lighthouse and there are at least 17 recorded shipwrecks in the vicinity.

The Island is not available for recreational use.

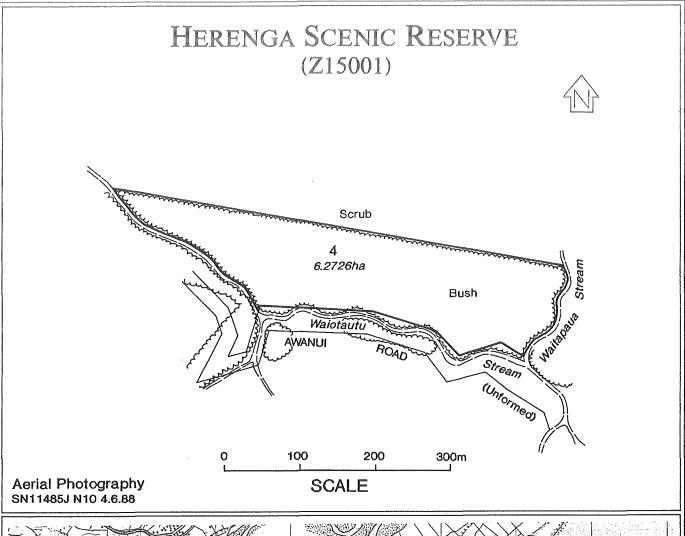
THREATS TO NATURAL AND HISTORIC VALUES

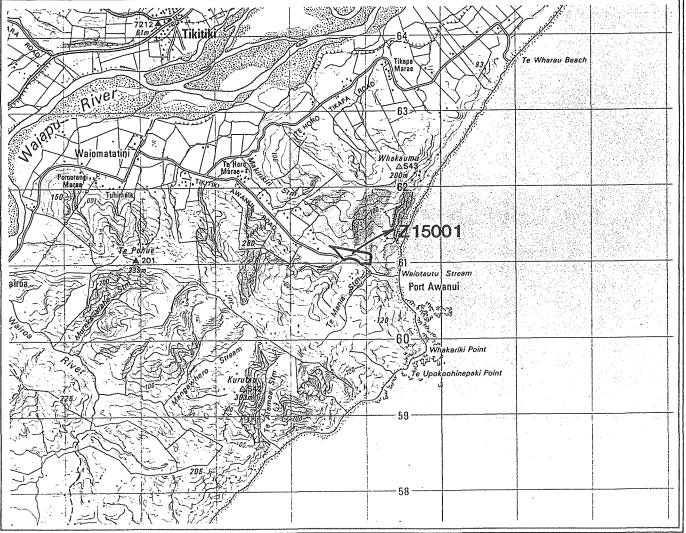
Pests include Norway rat, boxthorn.

MANAGEMENT

Management Needs: pest control; interpretation; rehabilitation planting; archaeological/historic survey; reclassification (possible historic or marine reserve).

Management Objectives: Primarily General Ecosystems Management (s.3.3.12 refers) subject to General Species (s.3.3.20 refers) and Threatened Species (s.3.3.21 refers). Historic Places (s.3.3.7 refers), Problem Plants (s.3.3.15 refers), Problem Animals (s.3.3.16 refers) and Marine Reserves (s.3.3.14 refers) also relevant.





PRODUCED BY DEPT. OF SURVEY & LAND INFORMATION, GISBORNE (Map Licence 1991/60/5)

HERENGA SCENIC RESERVE

Field Centre:

Gisborne

Inventory Ref:

Z15001

Local Authority:

Gisborne DC

File Ref:

RSN003

Sub Region:

Eastern Coast

Area (ha):

6.2726

Tangata Whenua:

Ngati Porou

CMP:

No

Legal Description:

Section 4, Block X, Waiapu SD.

General Description:

Coastal forest, History.

NATURAL AND HISTORIC VALUES

Coastal kawakawa/kohekohe forest, kanuka and manuka scrub, pohutukawa forest. 'High' botanical conservation value (Beade4l 1989, Shaw 1986). Fauna include common bush birds also kereru, and coastal birds. 'Potential' SSWI ranking (Rasch 1989). The reserve adjacent to Port Awanui which was established during the nineteenth century. Recreational opportunities include walking and the reserve provides access to the coast.

THREATS TO NATURAL AND HISTORIC VALUES

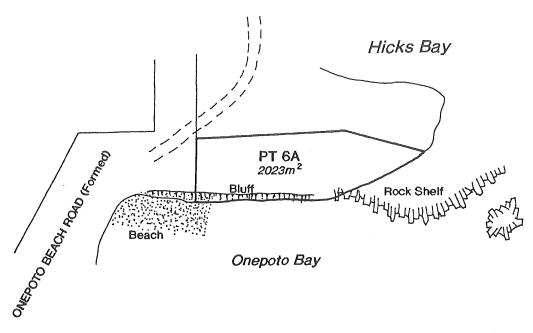
Pests include: domestic stock, possums, honeysuckle, wilding pine, blackberry. There is also a fire risk during Summer.

MANAGEMENT

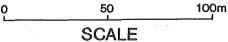
Management Needs: fencing; signage; track; pest control; archaeological survey.

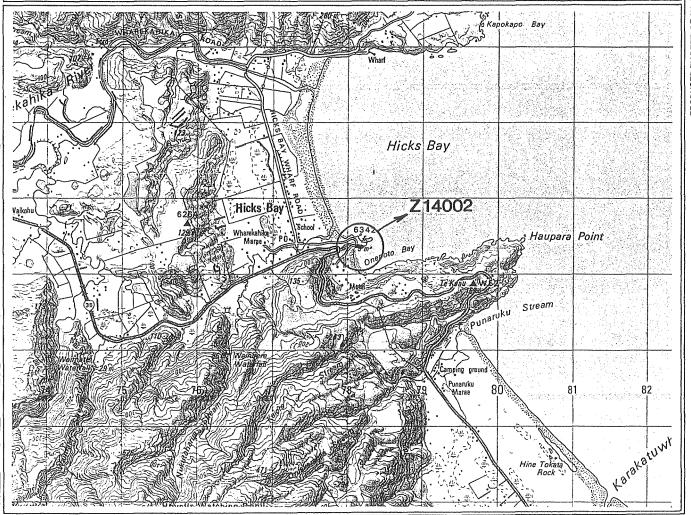
Management Objectives: Primarily General Ecosystems Management (s. 3. 3. 12 refers) and General Species (s. 3. 3. 20 refers). Historic Places (s. 3. 3. 7 refers), Problem Plants (s. 3. 3. 15 refers), Problem Animals (s. 3. 3. 16 refers) and Recreation Opportunities (s. 3. 4. 2 refers) also relevant.





Aerial Photography SN 5134 C1/6 14.10.1977





PRODUCED BY DEPT. OF SURVEY & LAND INFORMATION, GISBORNE (Map Licence 1991/60/5)

HICKS BAY BOAT RAMP RESERVE

Field Centre:

Gisborne

Inventory Ref:

Z14002

Local Authority:

Gisborne DC

File Ref:

8/865

Sub Region:

Eastern Coast

Area (ha):

0.2023

Tangata Whenua:

Te Whanau-a-Tuwhakairioa

CMP:

No

Legal Description:

Part Wharekahika 6A Block, Block VIII, Matakaoa SD.

General Description:

Recreation, coastal.

NATURAL AND HISTORIC VALUES

Mainly exotic grassland with some areas of sedgelands, sandfields and pohutukawa treeland. 'Moderate' botanical conservation value. One of few areas of coastal Crown Land in the Pukeamaru Ecological District (Beadel 1989).

Fauna include: intertidal rock-pool fauna.

The land was gifted to the Crown around 1900 and offers public access to the coast. There are general coastal recreational opportunities in the area.

THREATS TO NATURAL AND HISTORIC VALUES

There is some pressure from adjacent land development.

MANAGEMENT

Management Needs: boat ramp; access; archaeological survey.

Management Objectives: Primarily General Ecosystems Management (s. 3. 3.12 refers) and Coastal Management (s. 3.3.18 refers). Recreation Opportunities (s. 3.4.2 refers), Historic Places (s. 3.3.7 refers) and Recreation Acces (s. 3.4.3 refers) also relevant.

OUCED BY DEPT. OF SURVEY & LAND INFORMATION, GISBORNE (Map Licence 1991/R0/5)

HICK'S BAY CONSERVATION AREA

Field Centre:

Gisborne

Inventory Ref:

Local Authority:

Gisborne DC

File Ref:

LSG004

Z14001

Sub Region:

Eastern coast

Area (ha):

20.9868

Tangata Whenua:

Te Whanau-a-Tuwhakairiora

CMP:

No

Legal Description:

Sections 2 and 24, Block VIII, Matakaoa SD.

General Description:

Duneland, wetland, pasture.

NATURAL AND HISTORIC VALUES

Exotic grasses, rushland (*Juncus maritimus*), sedgeland, sandfield. Species of interest include pingao and *Carex pumila*. 'Exceptional' botanical value. Part of a highly diverse example of representative vegetation types (Beadel 1989). This consists of duneland (50% wetland, 50% grassland). It is part of a category 1 Recommended Area for Protection (Regnier et al 1988).

Fauna include New Zealand dotterel, bittern, banded dotterel.

There is potential for general coastal recreation at the site.

THREATS TO NATURAL AND HISTORIC VALUES

Pests include: domestic stock. Other threats include low-moderate (seasonal) visitor pressure.

MANAGEMENT

Management Needs: pest control (plant pest inventory); (stock exclusion); fencing; grazing licence; resource inventory; archaeological survey.

Management Objectives: Primarily General Species (s.3.3.20 refers) and General Ecosystems Management (s.3.3.12 refers). Recreation Opportunities (s.3.4.2 refers), Problem Animals (s.3.3.16 refers), Managing Proposals for Access, Resource Extraction, Occupation (s.3.3.8 refers) and Historic Places (s.3.3.7 refers) also relevant.

PRODUCED BY DEPT. OF SURVEY & LAND INFORMATION, GISBORNE (Map Licence 1991/60/5)

OKITU BUSH SCENIC RESERVE

Field Centre:

Gisborne

Inventory Ref:

Y18070

Local Authority:

Gisborne DC

File Ref:

RSN027

Sub Region:

Eastern Coast

Area (ha):

3.2660

Tangata Whenua:

Ngati Oneone

CMP:

No

Legal Description:

Lot 4, DP 5793, Block IV, Turanganui SD.

General Description:

Coastal forest, community involvement, scenic value.

NATURAL AND HISTORIC VALUES

Mixed broadleaved forest in the Waiapu Ecological District. A small area of natural puririkohekohe-karaka forest, is supplemented by native plantings (including pohutukawa, ngaio, taupata, karo, akeake, tarata and arange of hebe and pseudopanax cultivars). Pocket of native vegetation in farmed and residential area. Fauna include: common bush birds.

Recreational opportunities include: picnicking, walking. There is also community planting associated with the reserve. Facilities include: tracks, signage, carpark, viewing platform.

THREATS TO NATURAL AND HISTORIC VALUES

Pests include: willow and thistle. Other threats include: fire and domestic rubbish.

MANAGEMENT

Management Needs: fencing; adjacent land use (sub-division); recreation opportunities.

Management Objectives: Primarily Recreation Opportunities (s.3.4.2 refers) subject to General Ecosystems Management (s.3.3.12 refers) and General Species (s.3.3.20 refers). Recreation Facilities (s.3.4.4 refers), and Community Involvement (s.3.5.1 refers) also relevant.

PRODUCED BY DEPT, OF SURVEY & LAND INFORMATION, GISBORNE (Map Licence 1991/60/5)

WAIKANAE STREAM CONSERVATION AREA

Field Centre:

Gisborne

Inventory Ref:

Y 18015,

Local Authority:

Gisborne DC

File Ref:

Y18036 COA120

Sub Region:

Eastern Coast

Area (ha):

10.9522

Tangata Whenua:

Te Aitanga-a-Mahaki

CMP:

No

Legal Description:

Sections 48, 50-54, 56 & 57, Block II Turanganui SD, and

Sections 13-21, Blocks III and VII, Turanganui SD.

General Description:

(Compromised) riparian values.

NATURAL AND HISTORIC VALUES

Riparian landscape, with community plantings and marine-estuarine values.

Fauna include: weka, eels.

Recreational opportunities include fishing.

THREATS TO NATURAL AND HISTORIC VALUES

include: blackberry, lupins. Other threats include adjacent industrial rats, landuse. toxic discharge (including sewerage), land reclamation, moderate pressure.

MANAGEMENT

Management Needs: fencing, ownership; weka monitoring and habitat management; archaeological survey.

Management Objectives: Primarily General Ecosystems Management (s. 3. 3.12 refers) and General Species (s. 3. 3.20 refers). Historic Places (s. 3.3.7 refers), Ecological Information, Survey and Monitoring (s. 3.3.13 refers), Land Classification and Disposal (s. 3.3.2 refers) and Freshwater Fish (s. 3.3.27 refers) also relevant.

UCED BY DEPT. OF SURVEY & LAND INFORMATION, GISBOI (Map Licence 1991/60/5)

WAIMAHURU BAY SCENIC RESERVE

Field Centre:

Gisborne

Inventory Ref:

Z16006

Local Authority:

Gisborne DC

File Ref:

CCL003

Sub Region:

Eastern Coast

Area (ha):

264.6751

Tangata Whenua:

CMP:

No

Legal Description:

Lot 1 DP 8481 & Section 2, Block VIII, Waipiro SD.

General Description:

Coastal forest, Landscape.

Whanau-a-Ruataupare; Iritekura

NATURAL AND HISTORIC VALUES

Southernmost extent of significant pohutukawa on the eastern side of the North Island. Kohekohe, kowhai, raukumara (*Brachyglottis perdicioides*; 80% of its total population). 'Very High' botanical conservation value (Beadel 1989).

Fauna include nesting seabirds and representative intertidal and subtidal marine animals (offshore).

There are general marine recreational opportunities in the reserve, such as diving. The area also has rare potential as a marine reserve, associated with one of the best examples of remnant coastal forest between Cape Paliser and East Island. The area is significant to Ngati Hineiti.

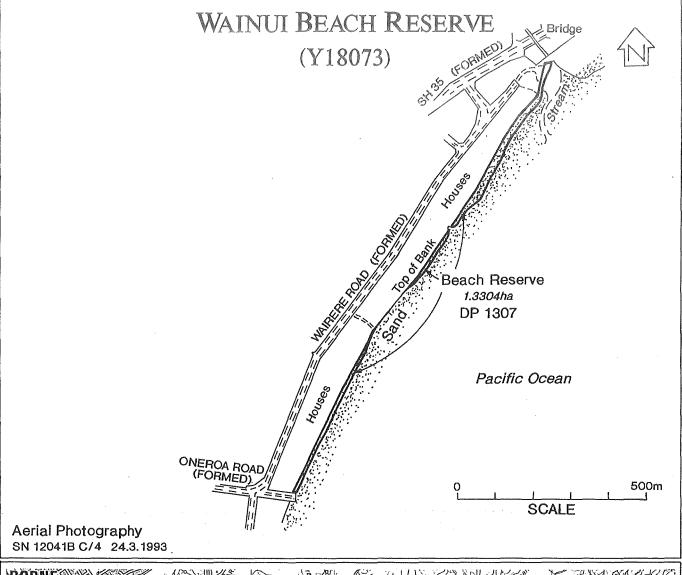
THREATS TO NATURAL AND HISTORIC VALUES

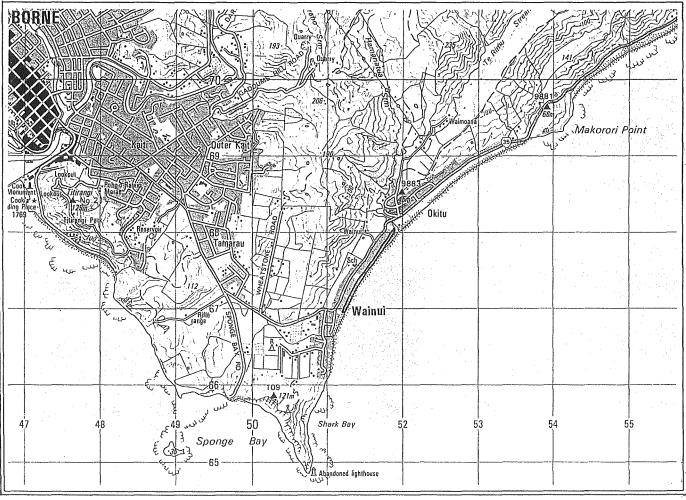
Pests include: possums, goats, pigs, cats, domestic stock, wilding pines, cannabis, broom. Other threats include adjacent forestry activities.

MANAGEMENT

Management Needs: fencing inventory; possum and goat control (high priority); plant pest control (wilding pine removal); name change; archaeological survey; rare plant (Raukumara daisy) monitoring; marine reserve.

Management Objectives: Primarily General Ecosystems Management (s. 3. 3.12 refers) subject to Threatened Species (s. 3.3.21 refers) and General Species (s. 3.3.20 refers). Problem Plants (s. 3.3.15 refers), Problem Animals (s. 3.3.16 refers), Land Classification and Disposal (s. 3.3.2 refers) and Marine Reserves (s. 3.3.14 refers) also relevant.





WAINUI BEACH LOCAL PURPOSE (ESPLANADE) RESERVE

Field Centre:

Gisborne

Inventory Ref:

Y18073

Local Authority:

Gisborne DC

File Ref:

8/1022

Sub Region:

Eastern Coast

Area (ha):

1.3304

Tangata Whenua:

Ngati Oneone

CMP:

No

Legal Description:

DP 1307, Block VIII, Turanganui SD.

General Description:

Coastal duneland, amenity and coastal value.

NATURAL AND HISTORIC VALUES

Coastal duneland area comprising steep foredune face fronted by incipient dune and beach foreshore. The duneland has been extensively modified by insensitive human development. Duneland flora comprises a range of exotic and indigenous plants typical of suburban coastal settlements. Fauna is mostly exotic, with remnant indigenous species (blue penguin and others) negatively impacted by introduced pests. No known historic values however there are significant historic values in the vicinity.

Recreational opportunities include: walking, beach recreation. The dunelands provide for public access to and along the foreshore, and are an important amenity value.

THREATS TO NATURAL AND HISTORIC VALUES

The integrity of the duneland is threatened by insensitive human developments; housing development to the crest of the dune, public and private accessways constructed across the dunes, property protection works along the face of the dunes, insensitive recreational use of the dunelands, introduced plant and animal pests.

MANAGEMENT

Management Needs: maintenance of the integrity of the dune system for its value as a natural protection against erosion and inundation by the sea (in accordance with the NZCPS policy 3.4.3), maintenance and enhancement of public access across and along the dunelands but manage adverse effects (NZCPS policies 3.5.1-3) Enhancement and maintenance of the amenity value of the dunelands.

Management Objectives: through an oversight in the late 1970's and early 1980's the Reserve is the only section of Wainui Beach foreshore which is not managed by the Gisborne DC as an esplanade reserve. It is proposed to revest this Reserve in the Gisborne DC. If revestment does not occur, the Reserve will be managed primarily for Recreation Opportunities (s. 3.4.2 refers) subject to General Ecosystems Management (s. 3.3.12 refers). Managing Occupation Proposals (s. 3.3.11) and 3.4.4 Recreation Facilities (3.4.4) are also relevant.