

 ${\it Cover:} \ {\it Waimakariri River looking toward Shaler Range and Southern Alps/K\bar{a} \ Tiritiri \ o \ te \ Moana.} \ {\it Photo:} \ {\it Graeme Kates}$ 

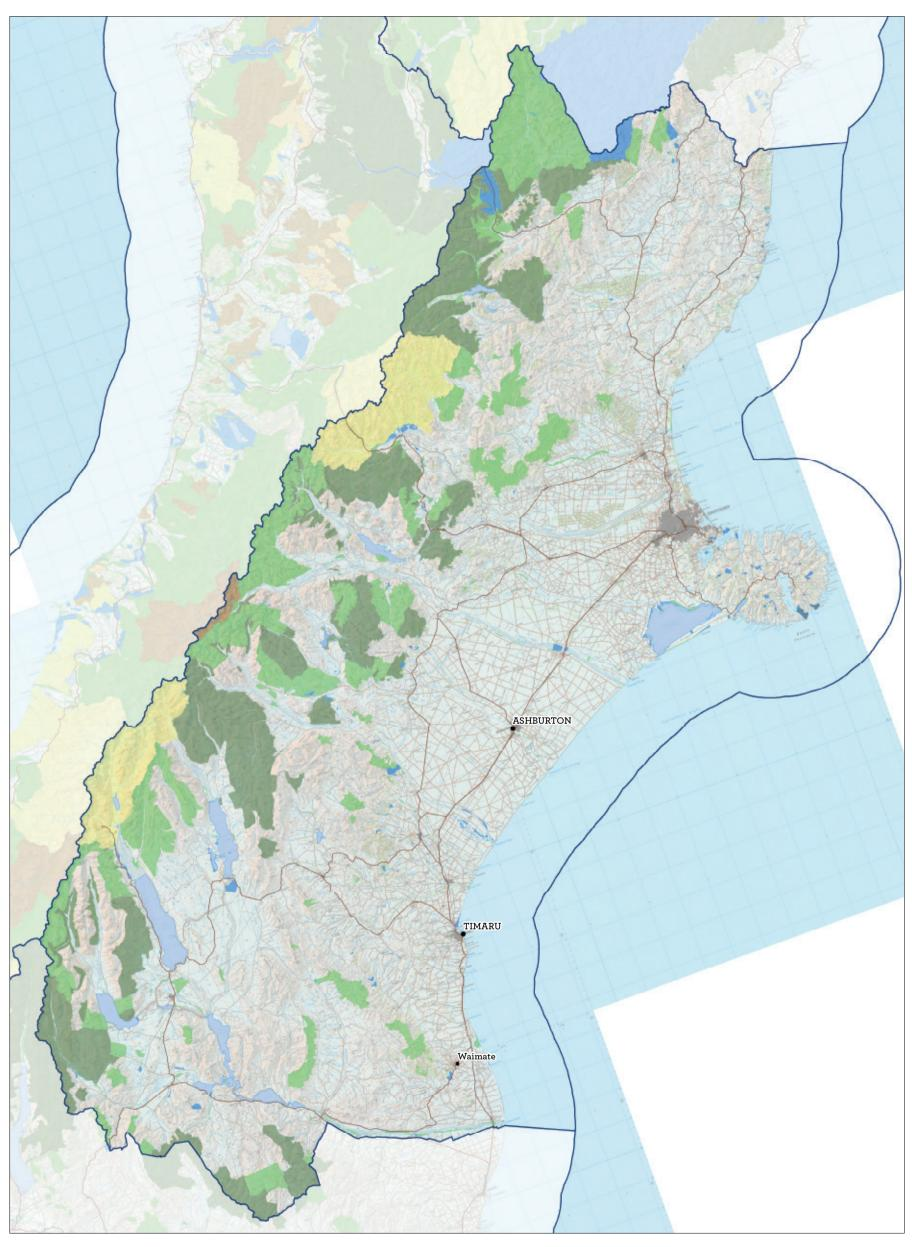
© Copyright September 2016, New Zealand Department of Conservation

ISBN 978-0-478-15074-2 (web) ISBN 978-0-478-15075-9 (print)

This publication is produced using paper sourced from well-managed, renewable and legally logged forests.

## Contents

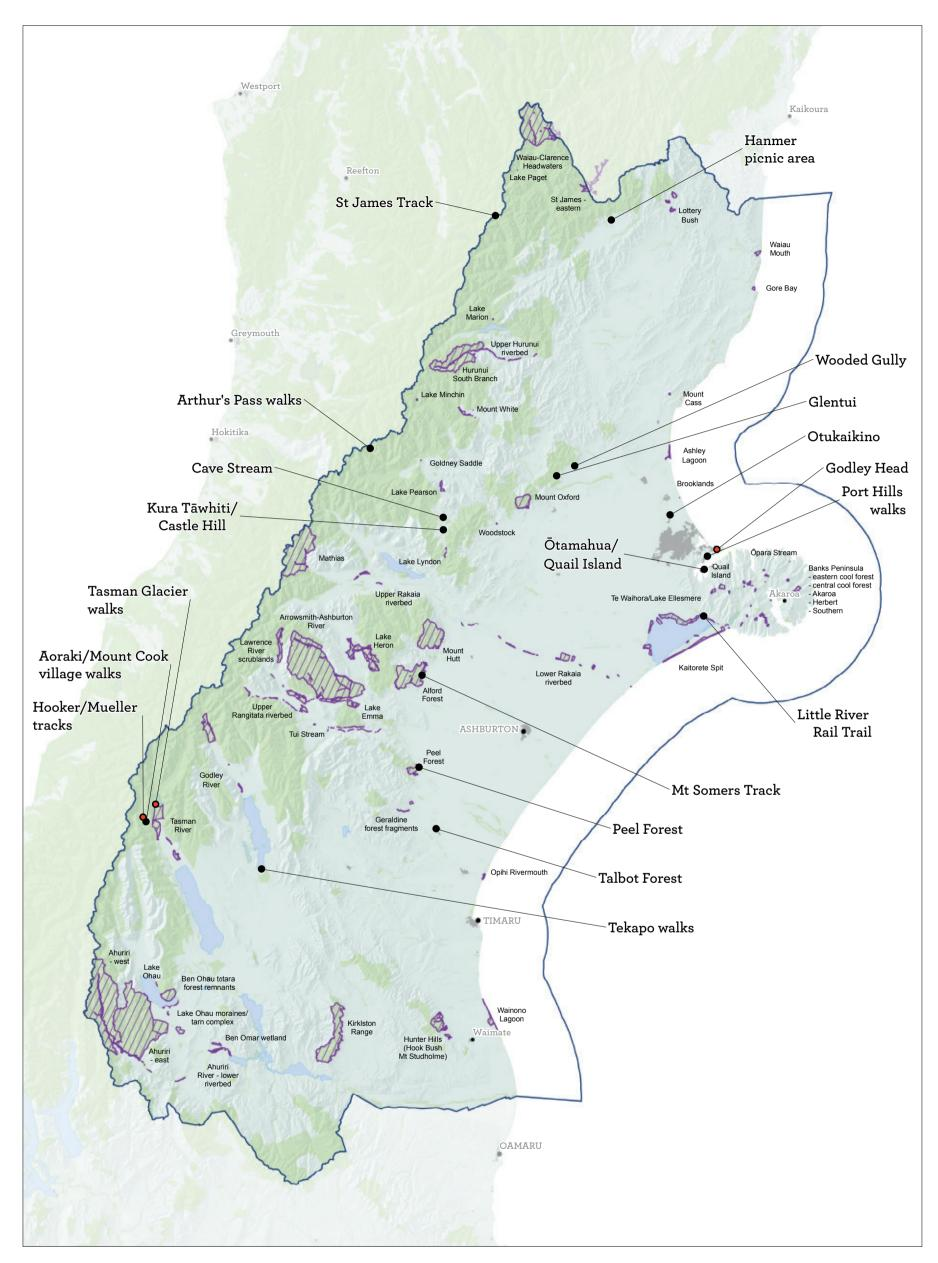
(see also Inventory of public conservation land and waters – maps and tables 7.1–7.23)	5
Map 2: Ecosystem priorities and Icon and Gateway destinations	6
Map 3: Visitor management zones overview (see also visitor management zone maps 8.1–8.23	) 7
Map 4: Aircraft access zones overview (see also aircraft access maps 9.1–9.23)	8
Map 5: Places overview	9
Map 5.1: National Parks Place	10
Map 5.1.1: National Parks Place—detail (North)	11
Map 5.1.2: National Parks Place—detail (South)	12
Map 5.2: Southern Conservation Parks Place	13
Map 5.2.1: Southern Conservation Parks Place—detail (North)	14
Map 5.2.2: Southern Conservation Parks Place—detail (South)	15
Map 5.3: Northern High-Country Place	16
Map 5.3.1: Northern High-Country Place—detail	17
Map 5.4: High-Country Basins Place	18
Map 5.4.1: High-Country Basins Place—detail (North)	19
Map 5.4.2: High-Country Basins Place—detail (South)	20
Map 5.5: Foothills Place	21
Map 5.5.1: Foothills Place—detail (North)	22
Map 5.5.2: Foothills Place—detail (Central)	23
Map 5.5.3: Foothills Place—detail (South)	24
Map 5.6: Braided Rivers/Ki Uta Ki Tai Place	25
Map 5.6.1: Braided Rivers/Ki Uta Ki Tai Place—detail (North)	26
Map 5.6.2: Braided Rivers/Ki Uta Ki Tai Place—detail (Central)	27
Map 5.6.3: Braided Rivers/Ki Uta Ki Tai Place—detail (South)	28
Map 5.7: Christchurch City/Ōtautahi Place	29
Map 5.8: Banks Peninsula/Te Pātaka o Rākaihautū Place	30
Map 5.8.1: Banks Peninsula/Te Pātaka o Rākaihautū Place—detail	31
Map 5.9: Coastal Land and Marine/Ki Tai Place	32
Map 5.9.1: Coastal Land and Marine/Ki Tai Place—detail (North)	33
Map 5.9.2: Coastal Land and Marine/Ki Tai Place—detail (Central)	34
Map 5.9.3: Coastal Land and Marine/Ki Tai Place—detail (South)	35
Map 6: Detail maps index	37
Maps 7.1–7.23: Inventory of public conservation land and waters	39
Maps 8.1–8.23: Visitor management zones—detail	95
Maps 9.1–9.23: Aircraft access zones—detail	119
Legend	de back cover



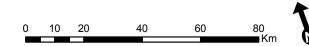
Map 1 Canterbury (Waitaha) overview Conservation Management Strategy Canterbury (Waitaha)

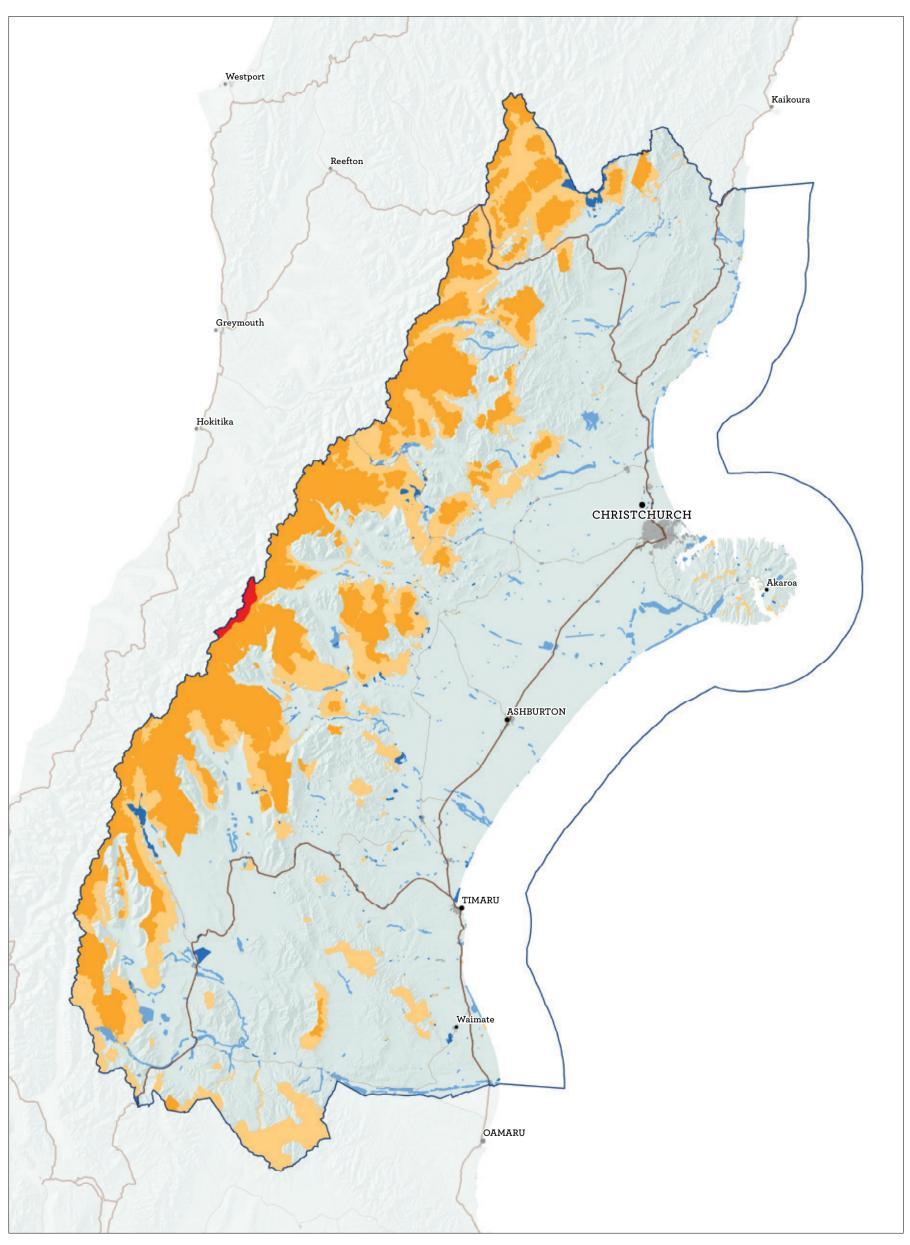






Map 2 Ecosystem priorities and Icon and Gateway destinations Conservation Management Strategy Canterbury (Waitaha)

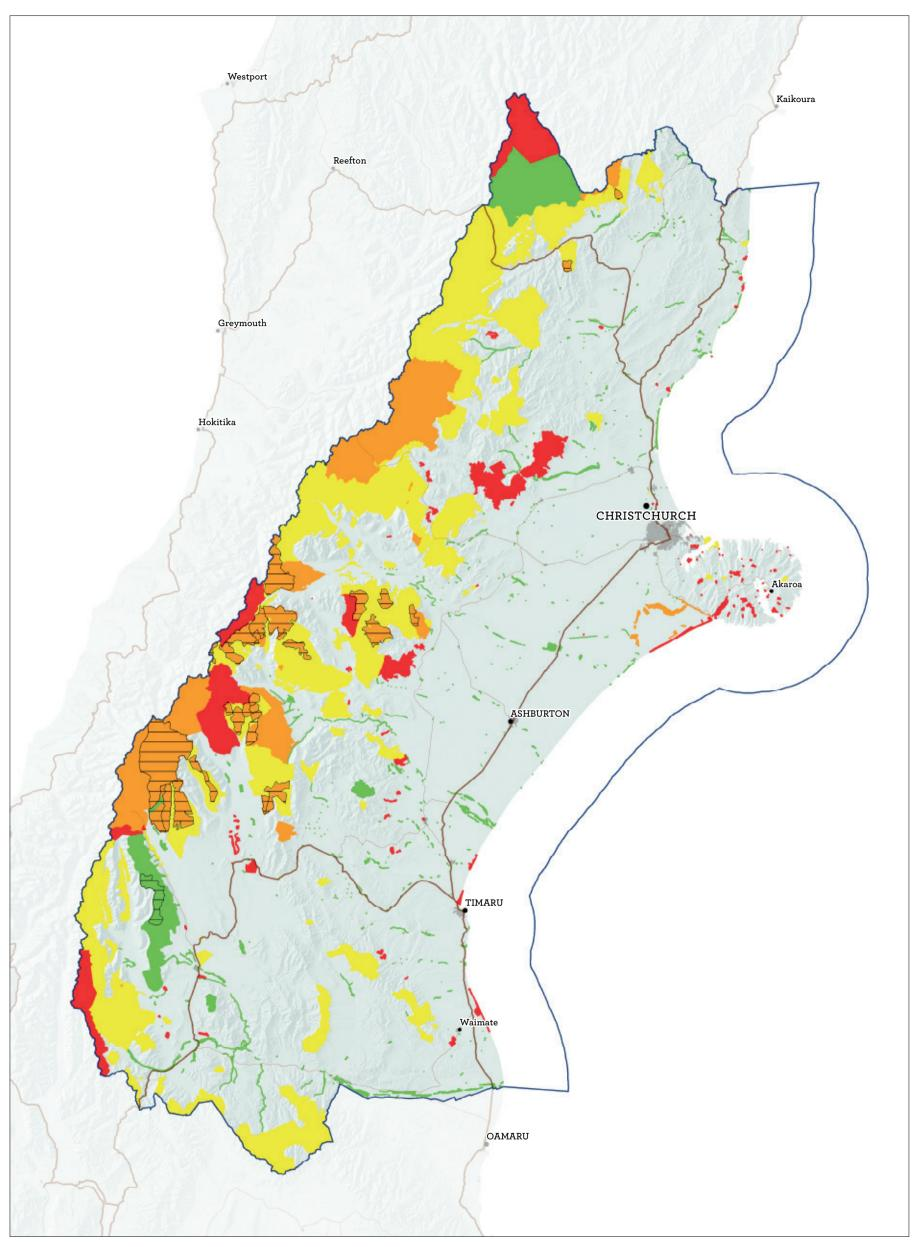




Map 3 Visitor management zones overview Conservation Management Strategy Canterbury (Waitaha)







Map 4 Aircraft access zones overview Conservation Management Strategy Canterbury (Waitaha)



